

August 2022



# Contents

1.0	DCP	Addendum	. 3
	1.1	Overview	3
	1.2	Operation	3
	1.3	Summary of 2015 DCP Update and Finalisation August 2022	3
	1.4	Supporting Information	4
Appe	ndix 1:	2022 DCP projects maps	. 6
Appe	ndix 2:	2015 DCP projects to be removed	19
Appe	ndix 3:	2022 DCP project list	70
Tab	Joc		
Idu	л <b>С</b> 5		
Table 1	: New DC	P projects compared to the 2015 DCP	5
<b>-</b> •			
Figu	ure:	S	
Figure :	1: Locatio	n of all2022 DCP projects	6
-		01 (Brunswick East) projects	
Figure 3	3: Area 00	02 (Brunswick) projects	8
Figure 4	4: Area 00	03 (Brunswick West) projects	9
Figure !	5: Area 00	04 (Coburg) projects	10
Figure (	6: Area <b>0</b> 0	05 (Pascoe Vale South) projects	11
Figure 7	7: Area 00	06 (Coburg North) projects	12
Figure 8	8: Area 0	07 (Pascoe Vale) projects	13
Figure 9	9: Area 0	08 (Oak Park) projects	14
Figure :	10: Area	009 (Fawkner) projects	15
Figure :	11: Area	010 (Hadfield) projects	16
_		011 (Glenroy) projects	
-		012 (Gowanbrae/Tullamarine) projects	



### 1.0 DCP ADDENDUM

#### 1.1 Overview

This addendum should be read in conjunction with the Incorporated Document 'Moreland Development Contributions Plan – Final 2015.'

The addendum provides a list of projects to be removed from the DCP's original project list, which are being substituted with new projects being added to the 2015 list.

This addendum is based on the report '2015 DCP Update and Finalisation August 2022'.

#### 1.2 Operation

The Moreland Development Contributions Plan (DCP) was scheduled to end on 30 June 2023. Amendment C215more extends the 2015 project completion date from 30 June 2023 to 30 June 2026 and came into operation on 14 April 2022.

The imposition of permit conditions requiring the payment of levies under this DCP will cease as of 1 July 2023. For planning permits issued on or before 30 June 2023:

- If the permit includes a condition which requires the payment of a development infrastructure levy, the development infrastructure levy is payable irrespective of when the development is carried out; and
- If a community infrastructure levy is required to be paid, the community infrastructure levy is payable if a building permit application for the approved development is made under the Building Act 1993 before 1 July 2023.

All projects funded by the DCP will be delivered or started by 30 June 2026.

#### 1.3 Summary of 2015 DCP Update and Finalisation August 2022

The Moreland whole of municipality Development Contributions Plan (DCP) was incorporated into the Planning Scheme by Amendment C133. Following public exhibition and a Panel Hearing, it was gazetted on 10 September 2015. In summary, the 2015 DCP included 842 projects with a total cost of \$114,921,542 (June 2012 dollars). The June 2022 value of these projects is \$149,822,076. The 2015 DCP was scheduled to end on 30 June 2023.

The 2015 DCP was based on Moreland's 10-year capital works program, which was developed in 2011, has been revised over the intervening years. Changes in policy priorities, receipt of grant funding and availability of new information since 2011 has generated changes to proposed works and the timing of works.

In addition, the concept of a 10-year DCP timeframe has proven to be too short for a large-scale DCP. This timeframe does not enable Council to reallocate projects over time as



priorities change. Also, it does not allow sufficient time to implement the outcomes of a reviewed DCP.

To address this situation, Council developed Amendment C215more which extends the 2015 completion date from 30 June 2023 to 30 June 2026. This change came into operation on 14 April 2022. The amendment did not change the deadline date for requiring the payment of levies or the levy rates themselves.

An extensive and iterative review of Council's capital works program has been undertaken, and projects in the 2015 DCP and the Council's capital works programmed to 2026. This review has developed an updated project list for the DCP.

The review identified 456 projects with a total cost of \$44,043,271 in 2012 dollars or \$57,302,003 in 2022 dollars that are removed from the 2015 DCP. Most of these projects are local road works in Brunswick West, Coburg, Pascoe Vale and Pascoe Vale South.

The review also revealed 291 new projects with a total cost of \$126,980,713 in 2022 dollars that are substituted into the revised 2022 DCP.

In summary, the 2022 DCP includes 678 projects with a total cost of \$203,116,488 in 2022 dollars. Of this total, 386 projects with a total cost of \$76,135,775 are original projects from the 2015 DCP and 291 projects with a total cost of \$127,144,978 are new projects.

Overall, the 2022 DCP represents a decrease of 165 project in number but an increase in cost of almost \$70 million (2022 dollars) when compared to the 2015 DCP. Importantly, the cost of projects (2022 dollars) for all charge areas is higher under the 2022 DCP than the 2015 DCP.

Also, there is no proposal to change the DCP levies.

The outcome of the analysis is that the total cost of the substitute projects is higher than the removed 2015 DCP projects for all 12 charge areas for each infrastructure type, as shown in Table 1 below.

#### 1.4 Supporting Information

Supporting information is presented as follows:

- Appendix 1 shows the maps of the 2022 DCP projects
- Appendix 2 lists the 2015 projects that will not be completed and are removed from the DCP
- Appendix 3 shows the revised 2022 DCP project list.



Table 1: New DCP projects compared to the 2015 DCP

Cha	rging Areas		New 20	22 Projects	Difference	to 2015 DCP
Charge Area Name	Charge Area No.	Infrastructure Type	Number of Projects	Apportioned Cost to MCA June 2022\$	Change in Project by Number	Change in Projects by Value 2022\$
Brunswick East	Area 001	Community Facility	3	\$8,714,453	-3	\$6,928,251
		Drainage	1	\$380,000	0	\$327,852
		Planning	1	\$164,265	0	\$0
		Roads	2	\$1,825,000	-16	\$28,291
Brunswick	Area 002	Community Facility	4	\$10,699,257	-2	\$7,338,886
		Drainage	14	\$2,860,194	10	\$1,869,389
		Roads	13	\$5,543,190	-43	\$90,429
Brunswick West	Area 003	Community Facility	1	\$1,187,500	-1	\$707,318
		Drainage	1	\$114,000	1	\$114,000
		Roads	3	\$1,307,000	-28	\$59,886
Coburg	Area 004	Community Facility	3	\$8,416,257	0	\$6,615,174
		Drainage	3	\$682,000	1	\$30,155
		Roads	43	\$9,135,260	-22	\$108,030
Pascoe Vale South	Area 005	Community Facility	2	\$766,669	0	\$99,664
		Roads	10	\$4,033,681	-26	\$486,395
Coburg North	Area 006	Community Facility	5	\$2,270,028	3	\$1,596,077
		Drainage	7	\$1,048,408	5	\$553,006
		Roads	31	\$3,359,228	2	\$199,500
Pascoe Vale	Area 007	Community Facility	4	\$3,836,379	1	\$2,234,057
		Drainage	16	\$2,439,627	15	\$1,331,490
		Roads	13	\$5,446,767	-36	\$98,097
Oak Park	Area 008	Community Facility	5	\$2,374,489	-2	\$1,458,301
		Drainage	2	\$612,750	1	\$566,860
		Roads	12	\$702,731	3	\$182,496
Hadfield	Area 009	Community Facility	6	\$8,232,498	2	\$7,137,273
		Roads	30	\$4,239,940	0	\$381,982
Fawkner	Area 010	Community Facility	1	\$3,848,073	1	\$3,848,073
		Drainage	1	\$1,039,300	1	\$1,039,300
		Roads	5	\$4,834,366	-9	\$3,111,820
Glenroy	Area 011	Community Facility	1	\$14,663,373	-2	\$13,289,049
		Roads	5	\$2,941,850	-31	\$257,639
Gowanbrae / Tullamarine	Area 012	Community Facility	0	\$1,624,199	0	\$1,624,199
		Roads	7	\$367,435	2	\$84,747
Total			255	\$119,710,166	-173	\$63,797,686



### APPENDIX 1: 2022 DCP PROJECTS MAPS

Moreland DCP - 2022 DCP Projects RD0828 RD0017 RD1236 RD3014N Projects RD0459 Original Road New Road New Drainage Original Drainage Original Community Facility New Community Facility Charge Areas Open Space kilometres

Figure 1: Location of all2022 DCP projects



Moreland DCP - Area 001 Projects Charge Areas Open Space 2022 Projects New Roads New Community Facility New Drainage Original Roads Original Community Facility Original Drainage **DR104N** Area 001 RD1190

Figure 2: Area 001 (Brunswick East) projects



RD0173 Moreland DCP - Area 002 Projects RD0318 RD1245 RD0168 PD0615 RD0484 ORD1235 a 003 Area 002 Area 0 Charge Areas Open Space 2022 Projects New Roads New Community Facility New Drainage Original Roads Original Community Facility Original Drainage

Figure 3: Area 002 (Brunswick) projects

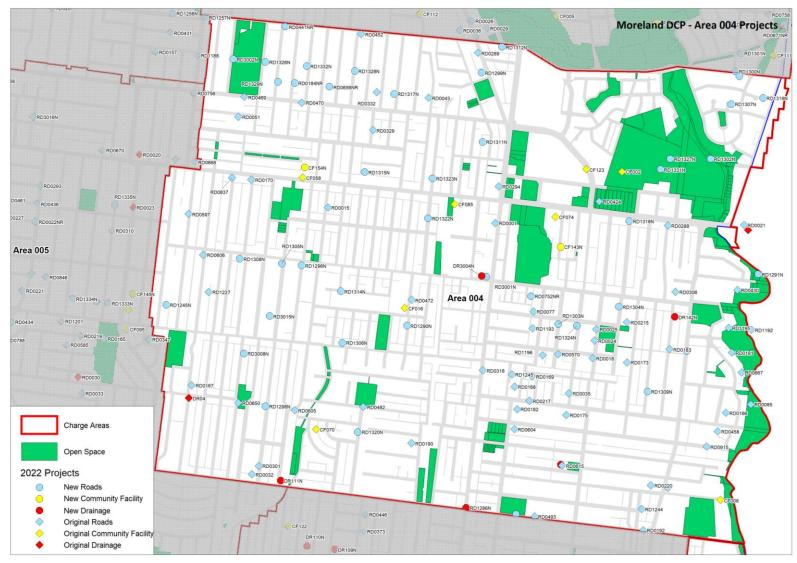


Moreland DCP - Area 003 Projects RD0585 @RD1285N RD0317 Area 003 DR131N Charge Areas Open Space 2022 Projects New Roads New Community Facility New Drainage Original Roads Original Community Facility Original Drainage

Figure 4: Area 003 (Brunswick West) projects



Figure 5: Area 004 (Coburg) projects



Moreland DCP - Area 005 Projects Charge Areas Open Space 2022 Projects New Roads New Community Facility Original Roads Original Community Facility RD0706 Original Drainage RD0481 ORD0791 CF100 Area 005 →RD1201 

Figure 6: Area 005 (Pascoe Vale South) projects



Figure 7: Area 006 (Coburg North) projects





Figure 8: Area 007 (Pascoe Vale) projects

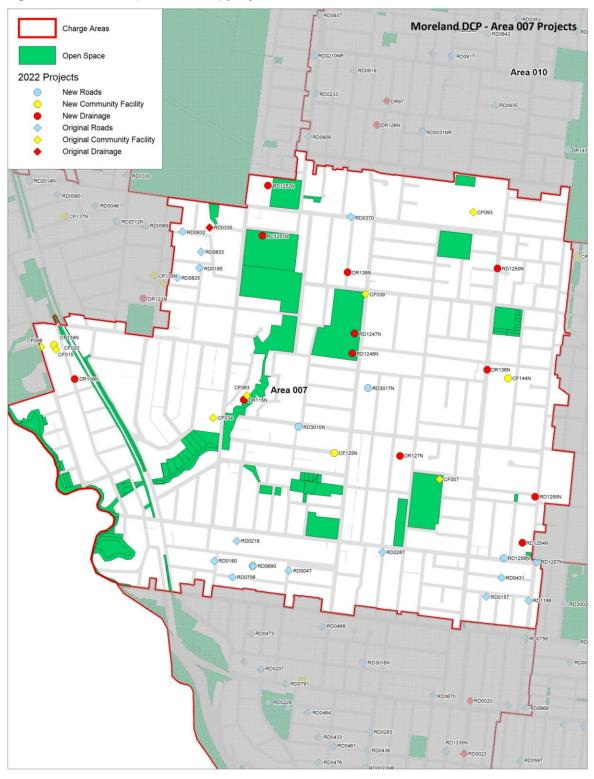




Figure 9: Area 008 (Oak Park) projects





Figure 10: Area 009 (Fawkner) projects

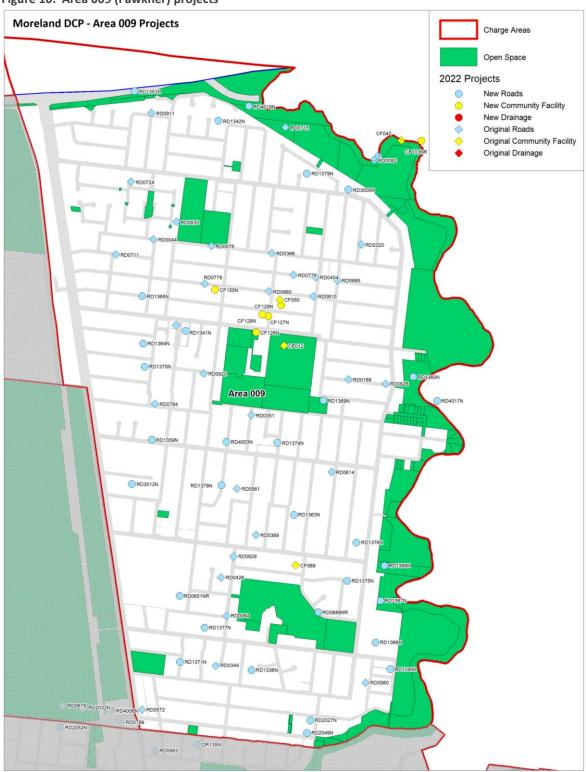




Figure 11: Area 010 (Hadfield) projects





Figure 12: Area 011 (Glenroy) projects

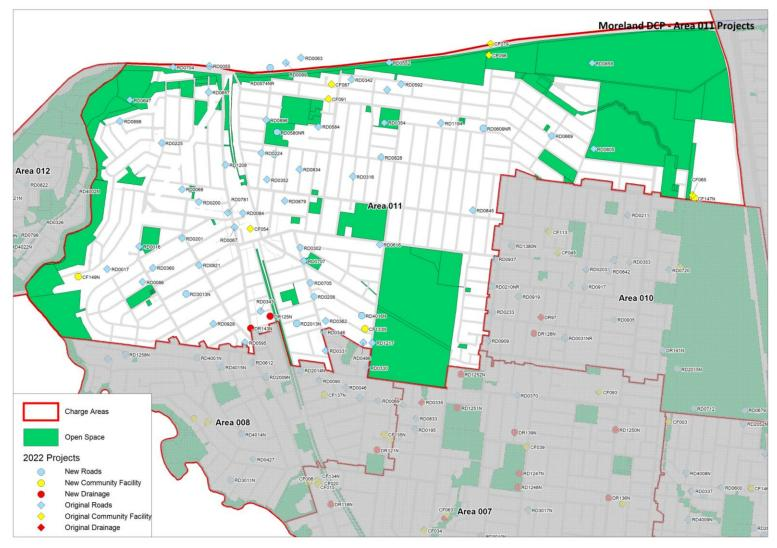
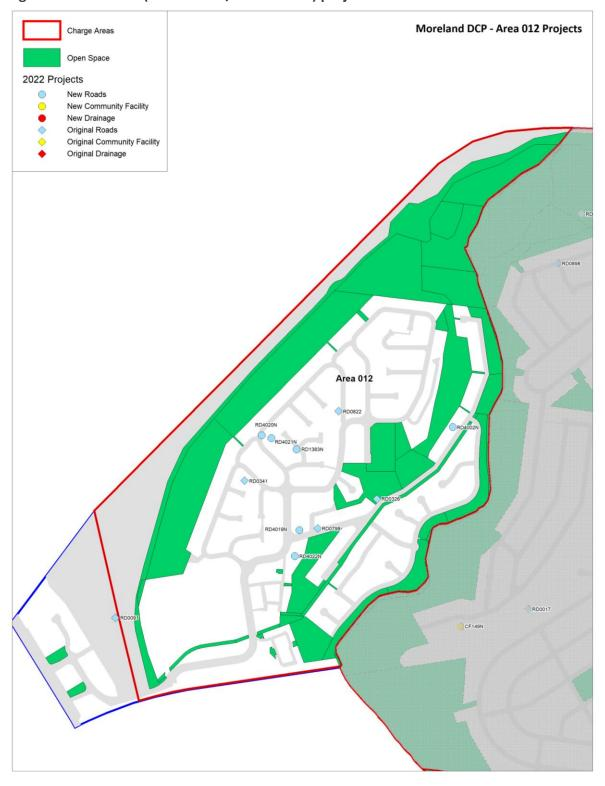




Figure 13: Area 012 (Gowanbrae/Tullamarine) projects





## APPENDIX 2: 2015 DCP PROJECTS TO BE REMOVED

2015 DCP Number	Category	Removed Project Description	Project Type	Charging Area	Suburb	Original Cost	2022 \$ Cost
CF011	CI	CLARRIE WOHLERS SENIOR CITZ FLEMING PARK UPGRADE 47 to 51 ALBERT ST, BRUNSWICK	Community Facility	Area 001 Area 002	Brunswick	\$723,600	\$943,350
CF018	CI	BRUNSWICK NEIGHBOURHOOD HOUSE 18 GARDEN STREET, BRUNSWICK	Community Facility	Area 002	Brunswick	\$502,740	\$655,417
CF021	CI	FAWKNER LEISURE CENTRE UPGRADE CB SMITH RESERVE 79 JUKES ROAD FAWKNER	Community Facility	Area 009	Fawkner	\$276,480	\$360,444
CF023	CI	BRUNSWICK NEIGHBOURHOOD HOUSE GARAGE 18 GARDEN STREET BRUNSWICK	Community Facility	Area 002	Brunswick	\$95,760	\$124,841
CF024	CI	PASCOE VALE AQUATIC CENTRE REDEVELOPMENT ROGERS RESERVE CUMBERLAND ROAD, PASCOE VALE	Community Facility	Area 004 Area 005 Area 006 Area 007 Area 008	Pascoe Vale	\$1,624,860	\$2,118,314
CF033	CI	BELAIR ST PUBLIC TOILETS 5 BELAIR GROVE, GLENROY	Community Facility	Area 011	Glenroy	\$140,400	\$183,038
CF048	CI	FAWKNER LEISURE CENTRE UPGRADE CB SMITH RESERVE 79 JUKES ROAD FAWKNER	Community Facility	Area 009	Fawkner	\$140,000	\$182,517
CF053	CI	SCOUT & GUIDE HALLS EVANS RESERVE FAWKNER	Community Facility	Area 009	Fawkner	\$216,300	\$281,988



2015 DCP Number	Category	Removed Project Description	Project Type	Charging Area	Suburb	Original Cost	2022 \$ Cost
CF055	CI	GLENROY SENIOR CITIZENS 5-11 CROMWELL ST GLENROY	Community Facility	Area 011	Glenroy	\$281,400	\$366,858
CF059	CI	MERRI CREEK MANAGEMENT COMMITTEE FACILITY 2 - 4 LEE STREET BRUNSWICK EAST	Community Facility	Area 001 Area 004 Area 006 Area 009	Brunswick East/North Fitzroy	\$51,975	\$67,759
CF060	CI	BALFE PARK PUBLIC TOILET 54-64 JOHN ST BRUNSWICK EAST	Community Facility	Area 001	Brunswick East/North Fitzroy	\$147,000	\$191,642
CF062	CI	MORRIS RESERVE HALL  11 BRENTWOOD AVE PASCOE VALE SOUTH	Community Facility	Area 003 Area 005	Pascoe Vale South	\$315,000	\$410,662
CF071	CI	HARRY ATKINSON CENTRE LAKE RESERVE- 2A GAFFNEY ST COBURG NORTH	Community Facility	Area 004 Area 006 Area 009 Area 011	Coburg North	\$216,720	\$282,536
CF072	CI	GUIDES HALL VANDERLOO RESERVE OAK PARK	Community Facility	Area 008	Oak Park	\$159,600	\$208,069
CF073	CI	GUIDES-SHED VANDERLOO RESERVE OAK PARK	Community Facility	Area 008	Oak Park	\$15,750	\$20,533
CF081	CI	FRASER RESERVE-PUBLIC TENNIS FACILITY 16-24 HOPETOUN AVE BRUNSWICK WEST	Community Facility	Area 002 Area 003	Brunswick West	\$36,120	\$47,089
CF084	CI	BRUNSWICK NEIGHBOURHOOD HOUSE 18 GARDEN STREET BRUNSWICK-2	Community Facility	Area 002	Brunswick	\$41,895	\$54,618
CF086	CI	PASCOE VALE SENIOR CITIZENS JAMES RESERVE 20 NORTON ST PASCOE VALE	Community Facility	Area 007	Pascoe Vale	\$284,288	\$370,623



2015 DCP Number	Category	Removed Project Description	Project Type	Charging Area	Suburb	Original Cost	2022 \$ Cost
CF098	CI	STORE WESTERN ENTRANCE PUBLIC TOILET-FORMELY RUSSELL ST PUBLIC TOILET BRIDGES RESERVE BELL STREET COBURG	Community Facility	Area 004	Coburg	\$63,000	\$82,132
CF104	CI	RAEBURN RESERVE-BOCCE-FOOTBALL 8-42 LANDELLS RD PASCOE VALE	Community Facility	Area 005 Area 007	Pascoe Vale	\$210,000	\$273,775
CF109	CI	SCOUT HALL 687 PASCOE VALE RD OAK PARK	Community Facility	Area 008	Oak Park	\$240,450	\$313,472
CF110	DI	NEWLANDS KINDERGARTEN PART OF COMMUNITY CENTRE	Community Facility	Area 004 Area 006	Coburg	\$683,100	\$890,551
CF116	DI	TINNING ST MORELAND CHILDCARE CO OP 77 TINNING STREET BRUNSWICK	Community Facility	Area 002	Brunswick	\$231,000	\$301,152
CF117	DI	NEWLANDS MCHC PART OF COMMUNITY BUILDING 20 MURRAY RD COBURG	Community Facility	Area 004 Area 006	Coburg	\$63,000	\$82,132
DR41	DI	GLENLYON RD JOHN NICHOLSON BRUNSWICK EAST	Drainage	Area 001	Brunswick East/North Fitzroy	\$40,000	\$52,148
DR03	DI	ALBERT ST to CNR GEORGE ST VICTORIA ALBERT BRUNSWICK	Drainage	Area 002	Brunswick	\$350,000	\$456,292



2015 DCP Number	Category	Removed Project Description	Project Type	Charging Area	Suburb	Original Cost	2022 \$ Cost
DR51	DI	MITCHELL ST BARROW DE CARLE BRUNSWICK	Drainage	Area 002	Brunswick	\$200,000	\$260,738
DR49	DI	DAVIES ST SYDNEY DE CARLE BRUNSWICK	Drainage	Area 002	Brunswick	\$70,000	\$91,258
DR24	DI	LOBB ST to BEITH DEAD END BRUNSWICK	Drainage	Area 002	Brunswick	\$140,000	\$182,517
DR29	DI	MUNRO ST TO LOCH LOUISA COBURG HARD22 (Part B) COBURG	Drainage	Area 004	Coburg	\$120,000	\$156,443
DR19	DI	MUNRO ST TO LOCH LOUISA COBURG HARD22 (PART A) COBURG	Drainage	Area 004	Coburg	\$380,000	\$495,402
DR10	DI	SHAW ST NEAR ADLER GR COBURG DEAD END ADLER COBURG NORTH	Drainage	Area 006	Coburg North	\$230,000	\$299,849
DR35	DI	MOASCAR STREET GALLIPOLI-REYNOLDS PASCOE VALE	Drainage	Area 007	Pascoe Vale	\$850,000	\$1,108,137



2015 DCP Number	Category	Removed Project Description	Project Type	Charging Area	Suburb	Original Cost	2022 \$ Cost
DR45	DI	CHRIS COURT DEVEREAUX DEAD END OAK PARK	Drainage	Area 008	Oak Park	\$35,200	\$45,890
RD0019	DI	DISRAELI GROVE LOUISVILLE-WALHALLA PASCOE VALE	Roads	Area 007	Pascoe Vale	\$250,000	\$325,923
RD0022	DI	MOASCAR STREET GALLIPOLI-REYNOLDS PASCOE VALE SOUTH	Roads	Area 005	Pascoe Vale South	\$107,148	\$139,688
RD0028	DI	HAWTHORN STREET SELBOURNE-REYNARD COBURG	Roads	Area 004	Coburg	\$400,000	\$521,476
RD0031	DI	SOUTH STREET DICKINSON-EVERITT HADFIELD	Roads	Area 010	Hadfield	\$220,000	\$286,812
RD0040	DI	HOPE STREET FRASER-PEARSON BRUNSWICK & BRUNSWICK WEST	Roads	Area 002	Brunswick	\$28,062	\$36,584
RD0040	DI	HOPE STREET FRASER-PEARSON BRUNSWICK - Part B	Roads	Area 003	Brunswick West	\$2,440	\$3,181



2015 DCP Number	Category	Removed Project Description	Project Type	Charging Area	Suburb	Original Cost	2022 \$ Cost
RD0048	DI	IRENE AVENUE LILY-SHORTS COBURG NORTH	Roads	Area 006	Coburg North	\$10,000	\$13,037
RD0049	DI	ORIENT GROVE FREDERICK-DEAD END BRUNSWICK	Roads	Area 002	Brunswick	\$30,366	\$39,588
RD0053	DI	LOTHAIR STREET LANGTREE-COONANS PASCOE VALE	Roads	Area 007	Pascoe Vale	\$12,601	\$16,428
RD0054	DI	BARRY STREET COLLIER-DAWSON LEFT CARRIAGEWAY BRUNSWICK	Roads	Area 002	Brunswick	\$13,944	\$18,179
RD0056	DI	ANDERSON STREET OHEA-EASTGATE PASCOE VALE	Roads	Area 007	Pascoe Vale	\$10,000	\$13,037
RD0057	DI	JUKES ROAD WILLIAM-MINONA FAWKNER	Roads	Area 009	Fawkner	\$38,539	\$50,243
RD0058	DI	ELIZABETH STREET CLAREMONT-BOYNE LEFT CARRIAGEWAY COBURG NORTH	Roads	Area 006	Coburg North	\$11,305	\$14,738



2015 DCP Number	Category	Removed Project Description	Project Type	Charging Area	Suburb	Original Cost	2022 \$ Cost
RD0060	DI	CHAPMAN AVENUE LYTTON-GLADSTONE GLENROY	Roads	Area 011	Glenroy	\$12,462	\$16,247
RD0066	DI	LYNDHURST CRESCENT DEAD END-ALBION BRUNSWICK EAST	Roads	Area 001	Brunswick East/North Fitzroy	\$27,053	\$35,269
RD0075	DI	KINROSS STREET OHEA-GAFFNEY PASCOE VALE & PASCOE VALE SOUTH	Roads	Area 005	Pascoe Vale South	\$6,500	\$8,474
RD0075	DI	KINROSS STREET OHEA-GAFFNEY PASCOE VALE - Part B	Roads	Area 007	Pascoe Vale	\$43,500	\$56,711
RD0076	DI	COONANS ROAD WOODLANDS-PARKSTONE PASCOE VALE	Roads	Area 007	Pascoe Vale	\$30,000	\$39,111
RD0083	DI	VICTORIA STREET BELLEVUE-ALICE COBURG	Roads	Area 004	Coburg	\$71,212	\$92,838
RD0092	DI	MALVERN AVENUE MELROSE-DEAD END TULLAMARINE	Roads	Area 012	Gowanbrae/Tulla marine	\$14,040	\$18,304



2015 DCP Number	Category	Removed Project Description	Project Type	Charging Area	Suburb	Original Cost	2022 \$ Cost
RD0093	DI	HOPE STREET LARNOO-WALLACE BRUNSWICK	Roads	Area 003	Brunswick West	\$34,327	\$44,752
RD0094	DI	HOPE STREET MELVILLE-DALGETY BRUNSWICK	Roads	Area 003	Brunswick West	\$18,761	\$24,459
RD0148	DI	TRAFFIC CALMING CAMERON STREET (SOUTH OF MORELAND ROAD) BRUNSWICK	Roads	Area 002	Brunswick	\$30,000	\$39,111
RD0149	DI	TRAFFIC CALMING GLENCAIRN AVENUE COBURG	Roads	Area 004	Coburg	\$20,000	\$26,074
RD0150	DI	COONANS ROAD LOTHAIR-WOODLANDS PASCOE VALE	Roads	Area 007	Pascoe Vale	\$20,000	\$26,074
RD0151	DI	Traffic Calming TARANA AVENUE PALANA WILLIAM GLENROY	Roads	Area 011	Glenroy	\$20,000	\$26,074
RD0152	DI	TRAFFIC CALMING SHORTS ROAD COBURG NORTH	Roads	Area 006	Coburg North	\$50,000	\$65,185



2015 DCP Number	Category	Removed Project Description	Project Type	Charging Area	Suburb	Original Cost	2022 \$ Cost
RD0154	DI	REMOVE KERB EXTENSION IN HENRY ST-ROSSER ST BRUNSWICK	Roads	Area 002	Brunswick	\$15,000	\$19,555
RD0155	DI	TRAFFIC CALMING ROSE ST TO MUNROE ST COBURG	Roads	Area 004	Coburg	\$15,000	\$19,555
RD0156	DI	TRAFFIC CALMING REYNARD ST TO SAUNDERS ST COBURG	Roads	Area 004	Coburg	\$10,000	\$13,037
RD0158	DI	INSTALL KERB EXTENSION FOR ANGLE PARKING PITT STREET NEAR LYGON STREET BRUNSWICK & BRUNSWICK EAST	Roads	Area 001	Brunswick East/North Fitzroy	\$12,000	\$15,644
RD0158	DI	INSTALL KERB EXTENSION FOR ANGLE PARKING PITT STREET NEAR LYGON STREET BRUNSWICK & BRUNSWICK EAST - Part B	Roads	Area 002	Brunswick	\$13,000	\$16,948
RD0159	DI	INSTALL DRIVEWAY LINK IN FRONT OF WARR PARK-DECARLE ST BRUNSWICK	Roads	Area 002	Brunswick	\$60,000	\$78,221
RD0160	DI	SPEED HUMPS MARJORY STREET ELIZABETH STREET & JAMES STREET FAWKNER	Roads	Area 009	Fawkner	\$25,000	\$32,592



2015 DCP Number	Category	Removed Project Description	Project Type	Charging Area	Suburb	Original Cost	2022 \$ Cost
RD0161	DI	SPEED HUMPS ANDERSON ROAD FAWKNER	Roads	Area 009	Fawkner	\$50,000	\$65,185
RD0162	DI	TRAFFIC CALMING MINCHA STREET BRUNSWICK WEST	Roads	Area 003	Brunswick West	\$20,000	\$26,074
RD0164	DI	REPLACE EXISTING DECK LAKE GV-NEAR ADVENTURE PLAYGROUND COBURG NORTH	Roads	Area 006	Coburg North	\$45,000	\$58,666
RD0171	DI	DE CARLE STREET DAVIES-MORELAND BRUNSWICK	Roads	Area 002	Brunswick	\$75,601	\$98,560
RD0172	DI	DE CARLE STREET MITCHELL-DONALD BRUNSWICK	Roads	Area 002	Brunswick	\$124,200	\$161,918
RD0174	DI	DE CARLE STREET DONALD-DAVIES BRUNSWICK	Roads	Area 002	Brunswick	\$115,000	\$149,924
RD0176	DI	COLLINS STREET MURRAY-OHEA COBURG	Roads	Area 004	Coburg	\$175,000	\$228,146



2015 DCP Number	Category	Removed Project Description	Project Type	Charging Area	Suburb	Original Cost	2022 \$ Cost
RD0177	DI	SHORE GVE MCMAHONS-CARR COBURG NORTH	Roads	Area 006	Coburg North	\$250,000	\$325,923
RD0179	DI	COONANS ROAD PARKSTONE-REYNARD PASCOE VALE	Roads	Area 007	Pascoe Vale	\$200,000	\$260,738
RD0184	DI	FLINDERS STREET OHEA-MURRAY COBURG	Roads	Area 004	Coburg	\$200,000	\$260,738
RD0185	DI	LOTHAIR STREET LANGTREE-COONANS PASCOE VALE SOUTH	Roads	Area 005	Pascoe Vale South	\$70,000	\$91,258
RD0186	DI	ALBION ST RAILWAY LINE-BREESE BRUNSWICK	Roads	Area 002	Brunswick	\$45,404	\$59,193
RD0187	DI	MCBRYDE STREET HARE-MARJORY FAWKNER	Roads	Area 009	Fawkner	\$22,144	\$28,869
RD0189	DI	OCONNOR STREET LYGON-DEAD END BRUNSWICK EAST	Roads	Area 001	Brunswick East/North Fitzroy	\$18,785	\$24,490



2015 DCP Number	Category	Removed Project Description	Project Type	Charging Area	Suburb	Original Cost	2022 \$ Cost
RD0191	DI	LINDSAY STREET GLENROY-ACACIA GLENROY	Roads	Area 011	Glenroy	\$11,995	\$15,638
RD0194	DI	ANDERSON STREET OHEA-EASTGATE PASCOE VALE SOUTH	Roads	Area 005	Pascoe Vale South	\$14,824	\$19,326
RD0196	DI	DALY STREET VICTORIA-HUNTER BRUNSWICK WEST	Roads	Area 003	Brunswick West	\$19,096	\$24,895
RD0197	DI	REYNARD STREET REYNOLDS-LEMNOS PASCOE VALE SOUTH	Roads	Area 005	Pascoe Vale South	\$23,759	\$30,974
RD0199	DI	SHORTS ROAD SHEPPARD-DEAD END COBURG NORTH	Roads	Area 006	Coburg North	\$17,107	\$22,302
RD0204	DI	DAWSON STREET HOLBROOK-MOULE BRUNSWICK WEST	Roads	Area 003	Brunswick West	\$84,381	\$110,007
RD0206	DI	CARLISLE STREET NICHOLSON-GLENORA COBURG	Roads	Area 004	Coburg	\$19,170	\$24,992



2015 DCP Number	Category	Removed Project Description	Project Type	Charging Area	Suburb	Original Cost	2022 \$ Cost
RD0210	DI	TRUSCOTT STREET WESTFARVIEW GLENROY & HADFIELD	Roads	Area 010	Hadfield	\$3,600	\$4,693
RD0210	DI	TRUSCOTT STREET WEST-FARVIEW GLENROY - Part B	Roads	Area 011	Glenroy	\$14,400	\$18,773
RD0213	DI	MUNRO STREET LOCH-LOUISA COBURG	Roads	Area 004	Coburg	\$125,778	\$163,976
RD0216	DI	CRAMER STREET SOUDAN-MURRAY COBURG	Roads	Area 004	Coburg	\$20,000	\$26,074
RD0222	DI	REYNARD STREET PORTLAND-BRUCE COBURG	Roads	Area 004	Coburg	\$66,940	\$87,269
RD0223	DI	CRAMER STREET BELL-SOUDAN COBURG	Roads	Area 004	Coburg	\$15,000	\$19,555
RD0226	DI	MOASCAR STREET MITCHELL-GALLIPOLI PASCOE VALE	Roads	Area 007	Pascoe Vale	\$13,260	\$17,287



2015 DCP Number	Category	Removed Project Description	Project Type	Charging Area	Suburb	Original Cost	2022 \$ Cost
RD0228	DI	LE CATEAU STREET GALLIPOLI-MITCHELL PASCOE VALE SOUTH	Roads	Area 005	Pascoe Vale South	\$15,000	\$19,555
RD0230	DI	WESTON STREET EWING-EWING BRUNSWICK	Roads	Area 002	Brunswick	\$21,000	\$27,377
RD0232	DI	PARKSTONE AVENUE THE BOULEVAR-HENLEY PASCOE VALE SOUTH	Roads	Area 005	Pascoe Vale South	\$22,243	\$28,998
RD0234	DI	HARTINGTON STREET HEATHER-HILTON GLENROY	Roads	Area 011	Glenroy	\$54,954	\$71,643
RD0235	DI	LE CATEAU STREET GALLIPOLI-MITCHELL PASCOE VALE	Roads	Area 007	Pascoe Vale	\$24,721	\$32,229
RD0240	DI	ROW-286-298 SYDNEY LANE DAVID-REAR 284 SYDNEY BOTH CARRIAGEWAYS BRUNSWICK	Roads	Area 002	Brunswick	\$26,250	\$34,222
RD0245	DI	KELSON STREET MUNRO-VICTORIA-RIGHT SIDE	Roads	Area 004	Coburg	\$12,554	\$16,367



2015 DCP Number	Category	Removed Project Description	Project Type	Charging Area	Suburb	Original Cost	2022 \$ Cost
RD0249	DI	UPFIELD PATH CENTRAL BIKEPATH BAKERS-SPRY COBURG NORTH	Roads	Area 006	Coburg North	\$21,971	\$28,643
RD0283	DI	TRAFFIC CALMING SAUNDERS STREET COBURG	Roads	Area 004	Coburg	\$30,000	\$39,111
RD0284	DI	SPLITTER ISLANDS-EITHER SIDE OF PRESTON STREET MUNRO STREET-PRESTON STREET COBURG	Roads	Area 004	Coburg	\$15,000	\$19,555
RD0285	DI	RODDA STREET BUDDS-BELL COBURG SOUTH OF NEW DEVELOPMENT COBURG	Roads	Area 004	Coburg	\$180,000	\$234,664
RD0286	DI	BREARLEY PARADE ROSE-MELVILLE COBURG & PASCOE VALE SOUTH	Roads	Area 004	Coburg	\$66,250	\$86,369
RD0286	DI	BREARLEY PARADE ROSE-MELVILLE PASCOE VALE - Part B	Roads	Area 005	Pascoe Vale South	\$58,750	\$76,592
RD0290	DI	ALBERT STREET LESLIE-SYDNEY BRUNSWICK	Roads	Area 002	Brunswick	\$700,000	\$912,583



2015 DCP Number	Category	Removed Project Description	Project Type	Charging Area	Suburb	Original Cost	2022 \$ Cost
RD0295	DI	HACKETT STREET GREENBANK-THISTLE PASCOE VALE	Roads	Area 007	Pascoe Vale	\$100,000	\$130,369
RD0297	DI	FALLON STREET UNION-COLLIER BRUNSWICK	Roads	Area 002	Brunswick	\$61,800	\$80,568
RD0298	DI	STATION STREET HALL-MORELAND WEST SIDE ONLY COBURG	Roads	Area 004	Coburg	\$175,000	\$228,146
RD0299	DI	FALLON STREET UNION-COLLIER LEFT CARRIAGEWAY BRUNSWICK	Roads	Area 002	Brunswick	\$120,000	\$156,443
RD0300	DI	STATION ROAD GLENROY-CORIO GLENROY	Roads	Area 011	Glenroy	\$334,950	\$436,671
RD0303	DI	SOUTH STREET EVERITT-JENSEN HADFIELD	Roads	Area 010	Hadfield	\$200,000	\$260,738
RD0304	DI	South Street Davies - Dickinson Glenroy & Pascoe Vale	Roads	Area 010	Hadfield	\$167,500	\$218,368



2015 DCP Number	Category	Removed Project Description	Project Type	Charging Area	Suburb	Original Cost	2022 \$ Cost
RD0304	DI	South Street Davies - Dickinson Glenroy & Pascoe Vale	Roads	Area 007	Pascoe Vale	\$82,500	\$107,554
RD0305	DI	PHILLIPS STREET SHAFTESBURY-REYNARD COBURG	Roads	Area 004	Coburg	\$400,000	\$521,476
RD0307	DI	SOUTH STREET JENSEN-WEST HADFIELD	Roads	Area 010	Hadfield	\$180,000	\$234,664
RD0308	DI	MCBRYDE STREET LYNCH-MAJOR FAWKNER	Roads	Area 009	Fawkner	\$634,725	\$827,485
RD0309	DI	LOUISA STREET VICTORIA-MUNRO COBURG	Roads	Area 004	Coburg	\$300,000	\$391,107
RD0311	DI	LOCHINVAR STREET WOODLANDS-DEAD END PASCOE VALE SOUTH	Roads	Area 005	Pascoe Vale South	\$221,725	\$289,061
RD0312	DI	TREVANNION STREET MELBOURNE-CORRIGAN GLENROY	Roads	Area 011	Glenroy	\$200,000	\$260,738



2015 DCP Number	Category	Removed Project Description	Project Type	Charging Area	Suburb	Original Cost	2022 \$ Cost
RD0313	DI	FALLON STREET UNION-COLLIER RIGHT CARRIAGEWAY BRUNSWICK	Roads	Area 002	Brunswick	\$62,000	\$80,829
RD0314	DI	PARKSTONE AVENUE THE BOULEVAR-HENLEY PASCOE VALE	Roads	Area 007	Pascoe Vale	\$17,407	\$22,693
RD0315	DI	SOMALI STREET GALLIPOLI-REYNOLDS PASCO VALE	Roads	Area 007	Pascoe Vale	\$28,257	\$36,838
RD0319	DI	HOWARTH STREET FRITH-BEITH BRUNSWICK	Roads	Area 002	Brunswick	\$12,000	\$15,644
RD0322	DI	PARKSIDE BOULEVARD ACACIA-PEPPERCORN PASCOE VALE SOUTH	Roads	Area 005	Pascoe Vale South	\$17,309	\$22,566
RD0324	DI	MURRAY STREET ACACIA-HAROLD GLENROY	Roads	Area 011	Glenroy	\$12,272	\$15,999
RD0328	DI	PEARSON STREET WHITBY-HOPE RIGHT CARRIAGEWAY BRUNSWICK WEST	Roads	Area 003	Brunswick West	\$35,675	\$46,509



2015 DCP Number	Category	Removed Project Description	Project Type	Charging Area	Suburb	Original Cost	2022 \$ Cost
RD0333	DI	BECKWITH STREET OHEA-WILSON COBURG	Roads	Area 004	Coburg	\$22,009	\$28,693
RD0336	DI	CANBERRA STREET DOWNS-GARNET BRUNSWICK	Roads	Area 002	Brunswick	\$18,167	\$23,684
RD0338	DI	NELSON STREET MUNRO-VICTORIA COBURG	Roads	Area 004	Coburg	\$24,037	\$31,337
RD0339	DI	WATCHTOWER ROAD JIKA-LYNN COBURG	Roads	Area 004	Coburg	\$11,206	\$14,609
RD0340	DI	QUARRY CIRCUIT DEAD END-FARM COBURG	Roads	Area 004	Coburg	\$23,153	\$30,184
RD0345	DI	DEVON ROAD OAK-PASCOE VALE PASCOE VALE & OAK PARK	Roads	Area 007	Pascoe Vale	\$25,000	\$32,592
RD0345	DI	DEVON ROAD OAK-PASCOE VALE PASCOE VALE - Part B	Roads	Area 008	Oak Park	\$25,000	\$32,592



2015 DCP Number	Category	Removed Project Description	Project Type	Charging Area	Suburb	Original Cost	2022 \$ Cost
RD0346	DI	DENYS STREET MINONA-TYSON FAWKNER	Roads	Area 009	Fawkner	\$17,160	\$22,371
RD0349	DI	MELBOURNE AVENUE GRANVILLE-WIDFORD GLENROY	Roads	Area 011	Glenroy	\$32,123	\$41,878
RD0350	DI	REYNARD STREET MITCHELL-TURNBULL PASCOE VALE SOUTH	Roads	Area 005	Pascoe Vale South	\$38,210	\$49,814
RD0355	DI	BLENHEIM STREET MURRELL-MELBOURNE GLENROY	Roads	Area 011	Glenroy	\$28,759	\$37,493
RD0357	DI	VICTORIA STREET BEITH-BOURKE BRUNSWICK	Roads	Area 002	Brunswick	\$20,444	\$26,653
RD0363	DI	HIGH STREET BELL-MURRAY COBURG	Roads	Area 004	Coburg	\$18,980	\$24,744
RD0365	DI	COZENS STREET CAMERON-SYDNEY BRUNSWICK	Roads	Area 002	Brunswick	\$20,000	\$26,074



2015 DCP Number	Category	Removed Project Description	Project Type	Charging Area	Suburb	Original Cost	2022 \$ Cost
RD0367	DI	LOUVAIN STREET CHARLES-GAFFNEY COBURG NORTH	Roads	Area 006	Coburg North	\$40,000	\$52,148
RD0368	DI	MCDONALD STREET MANTELL-GAFFNEY COBURG NORTH	Roads	Area 006	Coburg North	\$30,000	\$39,111
RD0372	DI	WILLIAMS ROAD MANTELL-GAFFNEY COBURG NORTH	Roads	Area 006	Coburg North	\$33,252	\$43,350
RD0382	DI	ROW-131 SYDNEY LANE CARRON-REAR 139 SYDNEY BOTH CARRIAGEWAYS COBURG	Roads	Area 004	Coburg	\$28,561	\$37,235
RD0391	DI	UPFIELD PATH CENTRAL BIKEPATH GAFFNEY-RENOWN COBURG NORTH	Roads	Area 006	Coburg North	\$28,984	\$37,786
RD0396	DI	POWER STREET OHEA-WESTGATE-RIGHT SIDE PASCOE VALE SOUTH	Roads	Area 005	Pascoe Vale South	\$15,364	\$20,030
RD0418	DI	VICTORIA GROVE STEWART-ALBION-LEFT SIDE BRUNSWICK	Roads	Area 002	Brunswick	\$30,566	\$39,849



2015 DCP Number	Category	Removed Project Description	Project Type	Charging Area	Suburb	Original Cost	2022 \$ Cost
RD0422	DI	KELSON STREET VICTORIA-BELL COBURG	Roads	Area 004	Coburg	\$200,000	\$260,738
RD0423	DI	VAUX STREET GALLIPOLI-MITCHELL PASCOE VALE SOUTH	Roads	Area 005	Pascoe Vale South	\$125,000	\$162,961
RD0425	DI	ROYAL PARADE BREARLEY-PRINCES PASCOE VALE SOUTH	Roads	Area 005	Pascoe Vale South	\$250,000	\$325,923
RD0428	DI	VICTORIA STREET RAILWAY-WATERFIELD COBURG	Roads	Area 004	Coburg	\$250,000	\$325,923
RD0429	DI	LORNE STREET WILSON-MCBRYDE FAWKNER	Roads	Area 009	Fawkner	\$123,028	\$160,390
RD0435	DI	FALLON STREET COLLIER-DAWSON BRUNSWICK	Roads	Area 002	Brunswick	\$203,000	\$264,649
RD0437	DI	CORRIGAN STREET TREVANNION-HARTINGTON GLENROY	Roads	Area 011	Glenroy	\$120,000	\$156,443



2015 DCP Number	Category	Removed Project Description	Project Type	Charging Area	Suburb	Original Cost	2022 \$ Cost
RD0438	DI	HILLVIEW AVENUE REYNARD-PURCHES PASCOE VALE SOUTH	Roads	Area 005	Pascoe Vale South	\$175,000	\$228,146
RD0439	DI	LYGON ST PARK-BRUNSWICK LEFT CARRIAGEWAY BRUNSWICK	Roads	Area 002	Brunswick	\$21,483	\$28,007
RD0440	DI	FREDERICK STREET OMARA-MAJOR FAWKNER	Roads	Area 009	Fawkner	\$19,903	\$25,947
RD0441	DI	JERSEY ST OHEA-GAFFNEYBOTH CARRIAGEWAYS COBURG	Roads	Area 004	Coburg	\$80,000	\$104,295
RD0443	DI	NAPPERBY STREET HUNTER-VICTORIA BRUNSWICK WEST	Roads	Area 003	Brunswick West	\$18,353	\$23,927
RD0444	DI	MORELL STREET WEST-MORLEY GLENROY	Roads	Area 011	Glenroy	\$20,683	\$26,964
RD0445	DI	ERROL AVENUE BLYTH-KATAWA BRUNSWICK	Roads	Area 002	Brunswick	\$12,232	\$15,947



2015 DCP Number	Category	Removed Project Description	Project Type	Charging Area	Suburb	Original Cost	2022 \$ Cost
RD0447	DI	MORELL STREET SADIE-WEST GLENROY	Roads	Area 011	Glenroy	\$25,038	\$32,642
RD0448	DI	JOLLEY STREET DEAD END-ALBION BRUNSWICK WEST	Roads	Area 003	Brunswick West	\$13,598	\$17,728
RD0449	DI	SHAMROCK STREET ROSE-GARNET BRUNSWICK & BRUNSWICK WEST	Roads	Area 002	Brunswick	\$6,901	\$8,997
RD0449	DI	SHAMROCK STREET ROSE-GARNET BRUNSWICK WEST - Part B	Roads	Area 003	Brunswick West	\$6,901	\$8,997
RD0450	DI	HATTER STREET EASTGATE-OHEA PASCOE VALE SOUTH	Roads	Area 005	Pascoe Vale South	\$14,947	\$19,486
RD0451	DI	SMITH STREET DALY-MELVILLE BRUNSWICK WEST	Roads	Area 003	Brunswick West	\$55,369	\$72,184
RD0455	DI	POWER STREET OHEA-WESTGATE-RIGHT SIDE PASCOE VALE	Roads	Area 005	Pascoe Vale South	\$429	\$559



2015 DCP Number	Category	Removed Project Description	Project Type	Charging Area	Suburb	Original Cost	2022 \$ Cost
RD0456	DI	BONWICK STREET MURRAY-MAJOR FAWKNER	Roads	Area 009	Fawkner	\$31,563	\$41,148
RD0460	DI	LYGON ST BARKLY-WESTON RIGHT CARRIAGEWAY BRUNSWICK EAST	Roads	Area 001	Brunswick East/North Fitzroy	\$31,475	\$41,034
RD0462	DI	ROYAL PARADE BREARLEY-PRINCES PASCOE VALE	Roads	Area 007	Pascoe Vale	\$48,760	\$63,568
RD0466	DI	MITCHELL PARADE VAUX-HACKETT PASCOE VALE	Roads	Area 007	Pascoe Vale	\$27,365	\$35,675
RD0471	DI	SUVLA GROVE SYDNEY-DEAD END COBURG NORTH	Roads	Area 006	Coburg North	\$25,000	\$32,592
RD0475	DI	DICKENS STREET WOODLANDS-PARKSTONE PASCOE VALE	Roads	Area 007	Pascoe Vale	\$31,548	\$41,129
RD0478	DI	MITCHELL PARADE THISTLE-BELL PASCOE VALE SOUTH	Roads	Area 005	Pascoe Vale South	\$30,000	\$39,111



2015 DCP Number	Category	Removed Project Description	Project Type	Charging Area	Suburb	Original Cost	2022 \$ Cost
RD0480	DI	GALLIPOLI PARADE MOASCAR-DEAD END PASCOE VALE SOUTH	Roads	Area 005	Pascoe Vale South	\$11,232	\$14,643
RD0485	DI	HATTER STREET EASTGATE-OHEA PASCOE VALE	Roads	Area 007	Pascoe Vale	\$19,305	\$25,168
RD0509	DI	UPFIELD PATH CENTRAL BIKEPATH FAME-BAKERS COBURG NORTH	Roads	Area 006	Coburg North	\$24,624	\$32,102
RD0510	DI	LORNE-ST BASIL HOMES BIKEPATH LORNE-MERRI CK PATH FAWKNER	Roads	Area 009	Fawkner	\$24,581	\$32,046
RD0548	DI	CLAREMONT STREET WHITTON-JACKSON COBURG NORTH	Roads	Area 006	Coburg North	\$150,000	\$195,554
RD0549	DI	MITCHELL PARADE HACKETT-THISTLE PASCOE VALE	Roads	Area 007	Pascoe Vale	\$80,000	\$104,295
RD0550	DI	WESTGATE STREET ANDERSON-CUMBERLAND PASCOE VALE	Roads	Area 007	Pascoe Vale	\$309,400	\$403,362



2015 DCP Number	Category	Removed Project Description	Project Type	Charging Area	Suburb	Original Cost	2022 \$ Cost
RD0551	DI	CHAMBERS STREET SHEFFIELD-SHEFFIELD COBURG	Roads	Area 004	Coburg	\$21,943	\$28,607
RD0553	DI	QUEENS PARADE ALBERT-DERBY FAWKNER	Roads	Area 009	Fawkner	\$250,667	\$326,792
RD0554	DI	ROYAL PARADE BELL-BREARLEY PASCOE VALE SOUTH	Roads	Area 005	Pascoe Vale South	\$279,125	\$363,892
RD0555	DI	PHILLIPS STREET REYNARD-MUNRO COBURG	Roads	Area 004	Coburg	\$361,758	\$471,620
RD0556	DI	MITCHELL COURT DEAD END-TREVANNION GLENROY	Roads	Area 011	Glenroy	\$75,000	\$97,777
RD0557	DI	MAGDALEN STREET CLEVE-BELL PASCOE VALE	Roads	Area 007	Pascoe Vale	\$225,000	\$293,330
RD0558	DI	BALLARD AVENUE BOYNE-BOYNE COBURG NORTH	Roads	Area 006	Coburg North	\$368,550	\$480,475



2015 DCP Number	Category	Removed Project Description	Project Type	Charging Area	Suburb	Original Cost	2022 \$ Cost
RD0562	DI	JEANINE CRESCENT PATRICIA-DEAD END FAWKNER	Roads	Area 009	Fawkner	\$132,000	\$172,087
RD0564	DI	LYGON ST PARK-BRUNSWICK-RIGHT CARRIAGEWAY BRUNSWICK EAST	Roads	Area 001	Brunswick East/North Fitzroy	\$150,000	\$195,554
RD0566	DI	VINCENT-WINIFRED LINK ROAD VINCENT-WINIFRED OAK PARK	Roads	Area 008	Oak Park	\$12,677	\$16,527
RD0567	DI	LINDA STREET AUDLEY-GLENCAIRN COBURG	Roads	Area 004	Coburg	\$250,000	\$325,923
RD0568	DI	BELL STREET BELL-MAGDALEN SERVICE ROAD PASCOE VALE SOUTH	Roads	Area 005	Pascoe Vale South	\$91,000	\$118,636
RD0569	DI	MITCHELL PARADE LE CATEAU-VAUX PASCOE VALE	Roads	Area 007	Pascoe Vale	\$100,640	\$131,203
RD0571	DI	ANDERSON STREET WESTGATE-BELL PASCOE VALE SOUTH	Roads	Area 005	Pascoe Vale South	\$150,000	\$195,554



2015 DCP Number	Category	Removed Project Description	Project Type	Charging Area	Suburb	Original Cost	2022 \$ Cost
RD0573	DI	LAKE GROVE GAFFNEY-DEAD END COBURG NORTH	Roads	Area 006	Coburg North	\$75,500	\$98,429
RD0574	DI	DALEY STREET TREVANNION-HARTINGTON GLENROY	Roads	Area 011	Glenroy	\$225,000	\$293,330
RD0575	DI	MITCHELL PARADE THISTLE-BELL PASCOE VALE	Roads	Area 007	Pascoe Vale	\$267,925	\$349,291
RD0577	DI	GALLIPOLI PARADE MOASCAR-DEAD END PASCOE VALE	Roads	Area 007	Pascoe Vale	\$75,000	\$97,777
RD0579	DI	PETERSON AVENUE JACKSON-OUTLOOK COBURG NORTH	Roads	Area 006	Coburg North	\$240,000	\$312,886
RD0580	DI	TREVANNION STREET CORRIGAN-HILTON GLENROY	Roads	Area 011	Glenroy	\$175,000	\$228,146
RD0581	DI	ORVIETO STREET MARAMA-DEAD END COBURG NORTH	Roads	Area 006	Coburg North	\$208,283	\$271,536



2015 DCP Number	Category	Removed Project Description	Project Type	Charging Area	Suburb	Original Cost	2022 \$ Cost
RD0582	DI	MCDOUGALL STREET BARKLY-DEAD END BRUNSWICK	Roads	Area 002	Brunswick	\$50,000	\$65,185
RD0583	DI	VICTORIA STREET WATERFIELD-CHANGE OF SEAL COBURG	Roads	Area 004	Coburg	\$11,723	\$15,283
RD0586	DI	LOWSON STREET LANIGAN-MCBRYDE FAWKNER	Roads	Area 009	Fawkner	\$32,440	\$42,292
RD0587	DI	MCBRYDE STREET FAY-JUNE FAWKNER	Roads	Area 009	Fawkner	\$36,346	\$47,384
RD0589	DI	ALICE STREET VICTORIA-BELL COBURG	Roads	Area 004	Coburg	\$29,665	\$38,674
RD0590	DI	JOHN STREET ARNOLD-MILLER BRUNSWICK EAST	Roads	Area 001	Brunswick East/North Fitzroy	\$27,330	\$35,630
RD0591	DI	CULLODEN STREET MELVILLE-WALES BRUNSWICK WEST	Roads	Area 003	Brunswick West	\$24,726	\$32,235



2015 DCP Number	Category	Removed Project Description	Project Type	Charging Area	Suburb	Original Cost	2022 \$ Cost
RD0596	DI	HILTON STREET WESTLOCKLEY GLENROY & HADFIELD	Roads	Area 010	Hadfield	\$33,670	\$43,895
RD0596	DI	HILTON STREET WEST-LOCKLEY GLENROY - Part B	Roads	Area 011	Glenroy	\$10,633	\$13,862
RD0598	DI	NORTH STREET WEST-BARUNAH HADFIELD	Roads	Area 010	Hadfield	\$25,038	\$32,642
RD0599	DI	AMESS STREET BRUNSWICK-PARK BRUNSWICK EAST	Roads	Area 001	Brunswick East/North Fitzroy	\$20,000	\$26,074
RD0602	DI	STATION ROAD CORIO-KIAMA GLENROY	Roads	Area 011	Glenroy	\$30,000	\$39,111
RD0607	DI	SELBOURNE STREET CLARENDON-HAWTHORN COBURG	Roads	Area 004	Coburg	\$20,000	\$26,074
RD0608	DI	BELL STREET BELL-MAGDALEN SERVICE ROAD PASCOE VALE	Roads	Area 007	Pascoe Vale	\$15,000	\$19,555



2015 DCP Number	Category	Removed Project Description	Project Type	Charging Area	Suburb	Original Cost	2022 \$ Cost
RD0609	DI	MAUDE AVENUE HILDA-HILTON GLENROY	Roads	Area 011	Glenroy	\$30,000	\$39,111
RD0611	DI	BROWN STREET BAXTER-SARGOOD COBURG	Roads	Area 004	Coburg	\$20,000	\$26,074
RD0617	DI	WATKINS STREET LOWSON-MCBRYDE FAWKNER	Roads	Area 009	Fawkner	\$20,527	\$26,761
RD0633	DI	WALLACE RESERVE BIKEPATH CARPARK-RING RD BIKEPATH GLENROY	Roads	Area 011	Glenroy	\$26,062	\$33,977
RD0634	DI	BRIDGES RESERVE BIKEPATH HARDING ST-RODDA ST COBURG	Roads	Area 004	Coburg	\$20,596	\$26,851
RD0635	DI	CERES MID ACCESS PATH BIKEPATH CERES NORTH-MERRI CK PATH BRUNSWICK EAST	Roads	Area 001	Brunswick East/North Fitzroy	\$29,554	\$38,529
RD0641	DI	MOONEE BLVD BIKEPATH FORK IN PATH-CH 687 GLENROY	Roads	Area 011	Glenroy	\$33,750	\$44,000



2015 DCP Number	Category	Removed Project Description	Project Type	Charging Area	Suburb	Original Cost	2022 \$ Cost
RD0642	DI	DEVEREAUX ST BIKEPATH CH 279-CH 528 OAK PARK	Roads	Area 008	Oak Park	\$28,479	\$37,128
RD0643	DI	MOONEE BLVD BIKEPATH CH 238-CH 447 GLENROY	Roads	Area 011	Glenroy	\$36,052	\$47,001
RD0645	DI	ADELAIDE BOULEVARD CHANGE WIDTH-DEAD END GOWANBRAE	Roads	Area 012	Gowanbrae/Tulla marine	\$28,822	\$37,575
RD0646	DI	DEVEREAUX ST BIKEPATH DEVEREAUX-CH 279 OAK PARK	Roads	Area 008	Oak Park	\$31,911	\$41,602
RD0648	DI	JOHN ST LINEAR PARK (INTERSECTION OF SUNBEAM STREET) BIKEPATH GLENROY	Roads	Area 011	Glenroy	\$15,913	\$20,746
RD0649	DI	ANDERSON STREET WESTGATE-BELL PASCOE VALE	Roads	Area 007	Pascoe Vale	\$114,275	\$148,979
RD0651	DI	LORNE STREET HUME-WEMBLEY FAWKNER	Roads	Area 009	Fawkner	\$60,964	\$79,478



2015 DCP Number	Category	Removed Project Description	Project Type	Charging Area	Suburb	Original Cost	2022 \$ Cost
RD0652	DI	MIDDLE STREET VOLGA-LAWRENCE HADFIELD	Roads	Area 010	Hadfield	\$304,500	\$396,974
RD0653	DI	WADHAM STREET WINONA-DEAD END PASCOE VALE	Roads	Area 007	Pascoe Vale	\$55,357	\$72,168
RD0654	DI	WYUNA STREET LORNE-YUNGERA FAWKNER	Roads	Area 009	Fawkner	\$143,325	\$186,851
RD0655	DI	PEACOCK STREET MCLEAN-ALBION BRUNSWICK WEST	Roads	Area 003	Brunswick West	\$13,909	\$18,133
RD0656	DI	LONSDALE STREET OHEA-MURRAY COBURG	Roads	Area 004	Coburg	\$208,775	\$272,178
RD0658	DI	QUEEN STREET LYGON-HICKFORD BRUNSWICK EAST	Roads	Area 001	Brunswick East/North Fitzroy	\$10,549	\$13,753
RD0659	DI	LOTHAIR STREET BERESFORD-LANGTREE PASCOE VALE SOUTH	Roads	Area 005	Pascoe Vale South	\$142,100	\$185,254



2015 DCP Number	Category	Removed Project Description	Project Type	Charging Area	Suburb	Original Cost	2022 \$ Cost
RD0660	DI	HENDERSON STREET HOPE-WHITBY BRUNSWICK WEST	Roads	Area 003	Brunswick West	\$27,818	\$36,266
RD0661	DI	WOODLANDS AVENUE HILLVIEW-WINIFRED PASCOE VALE	Roads	Area 007	Pascoe Vale	\$293,475	\$382,600
RD0662	DI	GORDON STREET DEVON-REYNARD COBURG	Roads	Area 004	Coburg	\$16,543	\$21,567
RD0664	DI	LOTHAIR STREET BERESFORD-LANGTREE PASCOE VALE	Roads	Area 007	Pascoe Vale	\$170,625	\$222,442
RD0671	DI	MEHEGAN AVENUE MURRAY-PETERSON COBURG NORTH	Roads	Area 006	Coburg North	\$150,000	\$195,554
RD0673	DI	CLARENCE STREET NICHOLSON-EDDIE BRUNSWICK EAST	Roads	Area 001	Brunswick East/North Fitzroy	\$714,000	\$930,835
RD0674	DI	FOURTH AVENUE MORELAND-SECOND BRUNSWICK	Roads	Area 002	Brunswick	\$146,000	\$190,339



2015 DCP Number	Category	Removed Project Description	Project Type	Charging Area	Suburb	Original Cost	2022 \$ Cost
RD0675	DI	ROBERTS STREET STEWART-LEE BRUNSWICK EAST	Roads	Area 001	Brunswick East/North Fitzroy	\$56,000	\$73,007
RD0677	DI	PARK STREET GIBSON-FLEMING BRUNSWICK WEST	Roads	Area 003	Brunswick West	\$97,254	\$126,789
RD0680	DI	WAVERLEY PARADE BREARLEY-BELL PASCOE VALE	Roads	Area 007	Pascoe Vale	\$72,103	\$94,000
RD0681	DI	WEST STREET GLENFERN-TRUSCOTT HADFIELD & GLENROY	Roads	Area 010	Hadfield	\$45,104	\$58,802
RD0681	DI	WEST STREET GLENFERN-TRUSCOTT GLENROY - Part B	Roads	Area 011	Glenroy	\$11,990	\$15,631
RD0682	DI	ALISTER STREET CHANGE OF SEAL-KING BRUNSWICK EAST	Roads	Area 001	Brunswick East/North Fitzroy	\$150,000	\$195,554
RD0683	DI	ALBERT STREET PEARSON-SYME BRUNSWICK	Roads	Area 002	Brunswick	\$184,305	\$240,277
RD0684	DI	TYSON STREET JUKES-DENYS KERB AND CHANNEL FAWKNER	Roads	Area 009	Fawkner	\$199,150	\$259,630



2015 DCP Number	Category	Removed Project Description	Project Type	Charging Area	Suburb	Original Cost	2022 \$ Cost
RD0687	DI	MERLYN STREET BOUNDARY-ORVIETO COBURG NORTH	Roads	Area 006	Coburg North	\$173,100	\$225,669
RD0688	DI	LORNE STREET KIDDLE-WILSON FAWKNER	Roads	Area 009	Fawkner	\$250,000	\$325,923
RD0689	DI	SUTHERLAND STREET ALBION-NEWMAN BRUNSWICK	Roads	Area 002	Brunswick	\$29,418	\$38,352
RD0690	DI	OHEA STREET DAVERN-NORTHGATE-BOTH CARRIAGEWAYS PASCOE VALE SOUTH	Roads	Area 005	Pascoe Vale South	\$16,900	\$22,032
RD0691	DI	PEARSON STREET ALBERT-HUNTER RIGHT CARRIAGEWAY BRUNSWICK WEST	Roads	Area 003	Brunswick West	\$19,727	\$25,718
RD0692	DI	PEARSON STREET HOPE-NEWMAN RIGHT CARRIAGEWAY BRUNSWICK WEST	Roads	Area 003	Brunswick West	\$45,432	\$59,229
RD0693	DI	PEARSON STREET HOPE-NEWMAN LEFT CARRIAGEWAY BRUNSWICK WEST	Roads	Area 003	Brunswick West	\$45,432	\$59,229



2015 DCP Number	Category	Removed Project Description	Project Type	Charging Area	Suburb	Original Cost	2022 \$ Cost
RD0694	DI	AUTUMN STREET OHEA-GAFFNEY COBURG	Roads	Area 004	Coburg	\$29,224	\$38,099
RD0695	DI	APPLEBY CRESCENT MELVILLE-TRENOWETH BRUNSWICK WEST	Roads	Area 003	Brunswick West	\$16,523	\$21,541
RD0696	DI	BARROW STREET GLENGYLE-THE AVENUE COBURG	Roads	Area 004	Coburg	\$28,358	\$36,970
RD0697	DI	MOLESWORTH STREET GAFFNEY-OHEA COBURG	Roads	Area 004	Coburg	\$34,619	\$45,132
RD0698	DI	BARKLY STREET RAILWAY LINE-SYDNEY BRUNSWICK	Roads	Area 002	Brunswick	\$62,544	\$81,538
RD0700	DI	Elizabeth Street Tilley-Livingstone Left Carriageways Coburg North	Roads	Area 006	Coburg North	\$35,416	\$46,171
RD0701	DI	Elizabeth Street Arthur-Jenkin Left Carriageways Coburg North	Roads	Area 006	Coburg North	\$48,328	\$63,005



2015 DCP Number	Category	Removed Project Description	Project Type	Charging Area	Suburb	Original Cost	2022 \$ Cost
RD0702	DI	HARDING STREET GLENORA-BARROW COBURG	Roads	Area 004	Coburg	\$63,760	\$83,123
RD0703	DI	CLAREMONT STREET ANDERSON-LOWSON FAWKNER	Roads	Area 009	Fawkner	\$25,272	\$32,947
RD0708	DI	SUSSEX STREET MURRAY-OHEA PASCOE VALE SOUTH	Roads	Area 005	Pascoe Vale South	\$56,481	\$73,634
RD0709	DI	REYNARD STREET RAILWAY-MCPHERSON COBURG	Roads	Area 004	Coburg	\$92,915	\$121,132
RD0714	DI	FODEN STREET DAWSON-COLLIER BRUNSWICK WEST	Roads	Area 003	Brunswick West	\$21,359	\$27,846
RD0716	DI	SHEFFIELD STREET SYDNEY-CHAMBERS COBURG	Roads	Area 004	Coburg	\$50,000	\$65,185
RD0717	DI	BLUCHER STREET WHEATSHEAF-WATERLOO GLENROY	Roads	Area 011	Glenroy	\$14,417	\$18,795



2015 DCP Number	Category	Removed Project Description	Project Type	Charging Area	Suburb	Original Cost	2022 \$ Cost
RD0718	DI	GREENWOOD STREET BELL-OHEA PASCOE VALE SOUTH	Roads	Area 005	Pascoe Vale South	\$33,800	\$44,065
RD0719	DI	NORTHGATE STREET OHEA-CLEVE PASCOE VALE	Roads	Area 007	Pascoe Vale	\$15,913	\$20,746
RD0721	DI	CATHERINE STREET DEAD END-BAKERS COBURG NORTH	Roads	Area 006	Coburg North	\$19,713	\$25,700
RD0722	DI	LESLIE STREET ALBERT-VICTORIA BRUNSWICK	Roads	Area 002	Brunswick	\$15,000	\$19,555
RD0723	DI	LANGTON STREET ARUNDEL-CHANGE OF WIDTH GLENROY	Roads	Area 011	Glenroy	\$12,250	\$15,970
RD0725	DI	DEAKIN STREET BERRY-REYNARD COBURG	Roads	Area 004	Coburg	\$16,354	\$21,321
RD0726	DI	LYGON STREET WESTON-PIERA-LEFT CARRIAGEWAYS BRUNSWICK EAST	Roads	Area 001	Brunswick East/North Fitzroy	\$16,898	\$22,030
RD0727	DI	TRENOWETH STREET ALBION-APPLEBY BRUNSWICK WEST	Roads	Area 003	Brunswick West	\$23,920	\$31,184
RD0728	DI	MAJOR ROAD BONWICK-WILLIAM FAWKNER	Roads	Area 009	Fawkner	\$83,290	\$108,584
RD0752	DI	HATTON GROVE SYDNEY-DEAD END COBURG	Roads	Area 004	Coburg	\$337,575	\$440,093
RD0753	DI	SUSSEX STREET MURRAY-OHEA PASCOE VALE	Roads	Area 007	Pascoe Vale	\$157,500	\$205,331



2015 DCP Number	Category	Removed Project Description	Project Type	Charging Area	Suburb	Original Cost	2022 \$ Cost
RD0754	DI	ROSE STREET REYNARD-PRINCES COBURG	Roads	Area 004	Coburg	\$168,000	\$219,020
RD0755	DI	BALMORAL AVENUE BELL-BREARLEY PASCOE VALE SOUTH	Roads	Area 005	Pascoe Vale South	\$216,625	\$282,412
RD0757	DI	SNELL GROVE NERISSA-WATERLOO OAK PARK	Roads	Area 008	Oak Park	\$82,304	\$107,299
RD0759	DI	COVENTRY STREET CHANGE OF WIDTH-GOWANBRAE RABOUT TULLAMARINE	Roads	Area 012	Gowanbrae/Tulla marine	\$33,000	\$43,022
RD0760	DI	NEWLANDS SERVICE RD ROAD NEWLANDS SOUTH- NEWLANDS NORTH SERVICE ROAD COBURG	Roads	Area 006	Coburg North	\$71,400	\$93,083
RD0761	DI	WILLIAM STREET SYDNEY-BREESE BRUNSWICK	Roads	Area 002	Brunswick	\$34,600	\$45,108
RD0762	DI	HENNESSY STREET UNION-DEAD END BRUNSWICK	Roads	Area 002	Brunswick	\$55,000	\$71,703
RD0763	DI	CLEVE ROAD OHEA-DIVIDED PASCOE VALE SOUTH	Roads	Area 005	Pascoe Vale South	\$30,550	\$39,828
RD0764	DI	RAILWAY PLACE UNION-DEAD END BRUNSWICK	Roads	Area 002	Brunswick	\$61,640	\$80,359
RD0765	DI	CHARLOTTE STREET BARINA-WATERLOO KERB AND CHANNEL OAK PARK	Roads	Area 008	Oak Park	\$120,250	\$120,250
RD0766	DI	GREGORY STREET CLIFF-DEAD END BRUNSWICK	Roads	Area 002	Brunswick	\$14,310	\$18,656
RD0767	DI	BALMORAL AVENUE BELL-BREARLEY PASCOE VALE	Roads	Area 007	Pascoe Vale	\$118,830	\$154,917
RD0768	DI	MALVERN-COVENTRY BIKEPATH MALVERN-COVENTRY TULLAMARINE	Roads	Area 012	Gowanbrae/Tulla marine	\$80,475	\$104,914



2015 DCP Number	Category	Removed Project Description	Project Type	Charging Area	Suburb	Original Cost	2022 \$ Cost
RD0769	DI	EPSOM COURT MCBRYDE-DEAD END FAWKNER	Roads	Area 009	Fawkner	\$34,450	\$44,912
RD0770	DI	JIKA STREET GRASSLAND-GOVERNORS COBURG	Roads	Area 004	Coburg	\$52,700	\$68,704
RD0773	DI	PETERSON AVENUE CLAREMONT-MEHEGAN COBURG	Roads	Area 006	Coburg North	\$115,000	\$149,924
RD0775	DI	ARMSTEAD AVENUE BELL-URQUHART COBURG	Roads	Area 004	Coburg	\$121,800	\$158,789
RD0777	DI	CLEVE ROAD OHEA-DIVIDED PASCOE VALE	Roads	Area 007	Pascoe Vale	\$254,800	\$332,180
RD0779	DI	BARKLY STREET MCDOUGALL-EWING BRUNSWICK	Roads	Area 002	Brunswick	\$155,002	\$202,075
RD0780	DI	THE LANE STREET MITCHELL-HACKETT PASCOE VALE SOUTH	Roads	Area 005	Pascoe Vale South	\$10,880	\$14,184
RD0782	DI	MARRSON PLACE RIDGEWAY-MOONEE GLENROY	Roads	Area 011	Glenroy	\$132,825	\$173,163
RD0785	DI	THE LANE STREET MITCHELL-HACKETT PASCOE VALE	Roads	Area 007	Pascoe Vale	\$240,451	\$313,474
RD0786	DI	FRITH STREET LOBB-VICTORIA BRUNSWICK	Roads	Area 002	Brunswick	\$101,500	\$132,325
RD0787	DI	LANGTREE AVENUE LOTHAIR-WOODLANDS PASCOE VALE	Roads	Area 007	Pascoe Vale	\$99,700	\$129,978
RD0792	DI	BALMORAL AVENUE BALMORAL-PRINCES PASCOE VALE SOUTH	Roads	Area 005	Pascoe Vale South	\$200,984	\$262,021
RD0795	DI	WINONA GROVE WADHAM-DEAD END PASCOE VALE	Roads	Area 007	Pascoe Vale	\$96,125	\$125,317



2015 DCP Number	Category	Removed Project Description	Project Type	Charging Area	Suburb	Original Cost	2022 \$ Cost
RD0796	DI	CAROLINE RISE ADELAIDE-DEAD END GOWANBRAE	Roads	Area 012	Gowanbrae/Tulla marine	\$60,500	\$78,873
RD0797	DI	CLARKE STREET GOULD-DEAD END COBURG NORTH	Roads	Area 006	Coburg North	\$90,000	\$117,332
RD0799	DI	PARK STREET DEAD END-DEVON PASCOE VALE & OAK PARK	Roads	Area 007	Pascoe Vale	\$50,000	\$65,185
RD0799	DI	PARK STREET DEAD END-DEVON PASCOE VALE - Part B	Roads	Area 008	Oak Park	\$50,000	\$65,185
RD0800	DI	KERNAN STREET KERNAN-DEAD END PASCOE VALE SOUTH	Roads	Area 005	Pascoe Vale South	\$15,580	\$20,311
RD0801	DI	SUSSEX STREET GAFFNEY-MARION PASCOE VALE - Part B	Roads	Area 006	Coburg North	\$29,550	\$38,524
RD0801	DI	SUSSEX STREET GAFFNEY-MARION PASCOE VALE &COBURG NORTH	Roads	Area 007	Pascoe Vale	\$8,826	\$11,506
RD0804	DI	CURTIN AVENUE DAVID-SUTHERLAND-BOTH CARRIAGEWAYS HADFIELD	Roads	Area 010	Hadfield	\$18,421	\$24,015
RD0806	DI	GARNET STREET ALBION-TINNING BRUNSWICK	Roads	Area 002	Brunswick	\$18,451	\$24,054
RD0808	DI	SHEFFIELD STREET PEARSON-DEAD END EAST BRUNSWICK	Roads	Area 002	Brunswick	\$13,944	\$18,179
RD0809	DI	MITCHELL PARADE THISTLE-BELL PASCOE VALE	Roads	Area 007	Pascoe Vale	\$10,478	\$13,660
RD0811	DI	DALY STREET SMITH-HAPLIN BRUNSWICK WEST	Roads	Area 003	Brunswick West	\$22,087	\$28,795
RD0812	DI	BARRY STREET COLLIER-DAWSON RIGHT CARRIAGEWAY BRUNSWICK	Roads	Area 002	Brunswick	\$12,363	\$16,118



2015 DCP Number	Category	Removed Project Description	Project Type	Charging Area	Suburb	Original Cost	2022 \$ Cost
RD0813	DI	STERLING STREET BARKLY-WESTON BRUNSWICK	Roads	Area 002	Brunswick	\$101,156	\$131,876
RD0814	DI	CROMWELL STREET GLENROY-MELBOURNE GLENROY	Roads	Area 011	Glenroy	\$31,414	\$40,954
RD0815	DI	WALKER STREET SMITH-HUNTER BRUNSWICK WEST	Roads	Area 003	Brunswick West	\$28,899	\$37,675
RD0816	DI	UNION STREET FALLON-GOODMAN BRUNSWICK	Roads	Area 002	Brunswick	\$15,185	\$19,797
RD0817	DI	TARANA AVENUE WILLIAM-PALANA GLENROY	Roads	Area 011	Glenroy	\$21,554	\$28,100
RD0818	DI	WILLIAM STREET MURRAY-BASIL FAWKNER	Roads	Area 009	Fawkner	\$26,842	\$34,994
RD0819	DI	MAY STREET GAFFNEY-OHEA COBURG	Roads	Area 004	Coburg	\$44,161	\$57,572
RD0820	DI	WILLIAM STREET DENYS-LOWSON FAWKNER	Roads	Area 009	Fawkner	\$74,179	\$96,706
RD0823	DI	ELIZABETH STREET MURRAY-CLAREMONT LEFT CARRIAGEWAY COBURG NORTH	Roads	Area 006	Coburg North	\$41,899	\$54,623
RD0824	DI	BALMORAL AVENUE BALMORAL-PRINCES PASCOE VALE	Roads	Area 007	Pascoe Vale	\$49,206	\$64,149
RD0830	DI	UNION STREET FITZGIBBON-GRANTHAM-BOTH CARRIAGEWAYS BRUNSWICK WEST	Roads	Area 003	Brunswick West	\$43,527	\$56,746
RD0831	DI	REYNARD STREET SHAFTESBURY-HAWTHORN COBURG	Roads	Area 004	Coburg	\$70,000	\$91,258
RD0835	DI	PEARSON STREET VICTORIA-WHITBY-LEFT CARRIAGEWAYS BRUNSWICK WEST	Roads	Area 003	Brunswick West	\$15,185	\$19,797
RD0836	DI	VICTORIA STREET SYDNEY-BEITH BRUNSWICK	Roads	Area 002	Brunswick	\$80,923	\$105,499



2015 DCP Number	Category	Removed Project Description	Project Type	Charging Area	Suburb	Original Cost	2022 \$ Cost
RD0838	DI	ETHEL STREET LORD-GLENLYON BRUNSWICK EAST	Roads	Area 001	Brunswick East/North Fitzroy	\$20,000	\$26,074
RD0839	DI	PRESTON STREET WILLIAM-MINONA FAWKNER	Roads	Area 009	Fawkner	\$18,850	\$24,575
RD0840	DI	SOUTH STREET SUSSEX-EAST GLENROY - Part B	Roads	Area 007	Pascoe Vale	\$7,500	\$9,778
RD0840	DI	SOUTH STREET SUSSEXEAST PASCOE VALE & HADFIELD	Roads	Area 010	Hadfield	\$42,500	\$55,407
RD0843	DI	VICTORIA STREET WILLIAM-THE AVENUE GLENROY - Part B	Roads	Area 008	Oak Park	\$19,900	\$25,943
RD0843	DI	VICTORIA STREET WILLIAM-THE AVENUE OAK PARK & GLENROY	Roads	Area 011	Glenroy	\$46,434	\$60,536
RD0844	DI	MAJOR ROAD BONWICK-WILLIAM FAWKNER	Roads	Area 009	Fawkner	\$84,226	\$109,805
RD0847	DI	LA ROSE STREET ALBION-TINNING BRUNSWICK	Roads	Area 002	Brunswick	\$20,237	\$26,383
RD0856	DI	COPE STREET OHEA-GAFFNEY COBURG	Roads	Area 004	Coburg	\$466,460	\$608,119
RD0857	DI	JUKES ROAD TYSON-CHANGE OF SEAL FAWKNER	Roads	Area 009	Fawkner	\$38,727	\$50,488
RD0861	DI	LOTHAIR STREET MORELAND-BERESFORD PASCOE VALE SOUTH	Roads	Area 005	Pascoe Vale South	\$101,500	\$132,325
RD0862	DI	MARSDEN AVENUE DEAD END-WADHAM PASCOE VALE	Roads	Area 007	Pascoe Vale	\$16,702	\$21,774
RD0863	DI	KEITH STREET BELL-URQUHART COBURG	Roads	Area 004	Coburg	\$109,725	\$143,047
RD0880	DI	SANDRA AVENUE ANDERSON-DEAD END FAWKNER	Roads	Area 009	Fawkner	\$344,750	\$449,447



2015 DCP Number	Category	Removed Project Description	Project Type	Charging Area	Suburb	Original Cost	2022 \$ Cost
RD0885	DI	HILTON STREET TREVANNION-CHURCHILL GLENROY	Roads	Area 011	Glenroy	\$29,422	\$38,357
RD0901	DI	KERNAN STREET KERNAN-DEAD END PASCOE VALE	Roads	Area 007	Pascoe Vale	\$26,660	\$34,756
RD0902	DI	WEST STREET FREEMAN-GLENFERN PASCOE VALE & HADFIELD	Roads	Area 007	Pascoe Vale	\$32,836	\$42,808
RD0902	DI	WEST STREET FREEMAN-GLENFERN GLENROY-1 - Part B	Roads	Area 010	Hadfield	\$34,176	\$44,555
RD0903	DI	SHAFTESBURY STREET BERRY-MUNRO COBURG	Roads	Area 004	Coburg	\$26,312	\$34,303
RD0905	DI	HARDING STREET BARROW-CHAMBERS COBURG	Roads	Area 004	Coburg	\$62,006	\$80,837
RD0907	DI	REYNARD STREET SYDNEY-RAILWAY COBURG	Roads	Area 004	Coburg	\$42,850	\$55,863
RD0908	DI	REYNARD STREET MCPHERSON-DRISHANE COBURG	Roads	Area 004	Coburg	\$88,283	\$115,094
RD0914	DI	WESTON STREET STERLING-LYGON BRUNSWICK & BRUNSWICK EAST	Roads	Area 001	Brunswick East/North Fitzroy	\$9,109	\$11,875
RD0914	DI	WESTON STREET STERLING-LYGON BRUNSWICK - Part B	Roads	Area 002	Brunswick	\$18,495	\$24,112
RD0916	DI	EUCRA STREET HILTON-NORTH HADFIELD	Roads	Area 010	Hadfield	\$30,537	\$39,811
RD0921	DI	HILTON STREET OGDEN-LISTON GLENROY & HADFIELD	Roads	Area 010	Hadfield	\$16,239	\$21,171
RD0921	DI	HILTON STREET OGDEN-LISTON GLENROY - Part B	Roads	Area 011	Glenroy	\$43,904	\$57,237
RD0922	DI	LOTHAIR STREET MORELAND-BERESFORD PASCOE VALE	Roads	Area 007	Pascoe Vale	\$50,669	\$66,057



2015 DCP Number	Category	Removed Project Description	Project Type	Charging Area	Suburb	Original Cost	2022 \$ Cost
RD0923	DI	VICTORIA STREET MELVILLE-DALY BRUNSWICK WEST	Roads	Area 003	Brunswick West	\$54,587	\$71,165
RD0924	DI	WATERLOO ROAD SNELL-DEVON GLENROY-1 - Part B	Roads	Area 007	Pascoe Vale	\$3,609	\$4,705
RD0924	DI	WATERLOO ROAD SNELL-DEVON PASCOE VALE & OAK PARK	Roads	Area 008	Oak Park	\$56,539	\$73,709
RD0926	DI	SALISBURY STREET BELL-HARDING COBURG	Roads	Area 004	Coburg	\$75,000	\$97,777
RD0927	DI	ALBION STREET KITCHENER-DUGGAN BRUNSWICK WEST	Roads	Area 003	Brunswick West	\$52,232	\$68,094
RD0929	DI	Elizabeth Street Livingstone-Arthur Left Carriageways Coburg North	Roads	Area 006	Coburg North	\$19,698	\$25,680
RD0933	DI	LYNCH ROAD HUME-EDWARD RESURFACING FAWKNER	Roads	Area 009	Fawkner	\$66,612	\$86,841
RD0934	DI	WILLIAM STREET PROSPECT-GRANDVIEW GLENROY	Roads	Area 011	Glenroy	\$13,595	\$17,724
RD0955	DI	HACKETT STREET GREENBANK-THISTLE PASCOE VALE SOUTH	Roads	Area 005	Pascoe Vale South	\$77,409	\$100,917
RD0957	DI	HACKETT STREET GREENBANK-THISTLE PASCOE VALE	Roads	Area 007	Pascoe Vale	\$97,500	\$127,110
RD1185	DI	HARTINGTON ST - GLENROY; MARLBOROUGH - GLENROY:BOTH CARRIAGEWAYS GLENROY	Roads	Area 011	Glenroy	\$46,000	\$59,970
RD1186	DI	ST PHILLIP ST - BRUNSWICK EAST; JOHN - LYGON:BOTH CARRIAGEWAYS BRUNSWICK EAST	Roads	Area 001	Brunswick East/North Fitzroy	\$38,610	\$50,335
RD1187	DI	O'HEA ST SUSSEX - LANSDOWN:BOTH CARRIAGEWAYS PASCOE VALE SOUTH	Roads	Area 005	Pascoe Vale South	\$48,066	\$62,663



2015 DCP Number	Category	Removed Project Description	Project Type	Charging Area	Suburb	Original Cost	2022 \$ Cost
RD1189	DI	LYGON ST - BRUNSWICK; PIERA - GLENLYON:LEFT CARRIAGEWAY BRUNSWICK EAST	Roads	Area 001	Brunswick East/North Fitzroy	\$15,309	\$19,958
RD1191	DI	GLENROY RD - GLENROY; WIDFORD - WHEATSHEAF:BOTH CARRIAGEWAYS GLENROY	Roads	Area 011	Glenroy	\$99,786	\$130,090
RD1205	DI	TRAFFIC CALMING GORDON STREET REYNARD TO MUNRO COBURG	Roads	Area 004	Coburg	\$25,000	\$32,592
RD1206	DI	DE CARLE ST - BRUNSWICK; STEWART - ALBION:BOTH CARRIAGEWAYS BRUNSWICK	Roads	Area 002	Brunswick	\$40,000	\$52,148
RD1207	DI	TRAFFIC CALMING MURRAY ST CLIFTONT TO LONSDALE COBURG	Roads	Area 004	Coburg	\$30,000	\$39,111
RD1209	DI	LYNCH RD - FAWKNER; HUME - EDWARD TRAFFIC ISLAND FAWKNER	Roads	Area 009	Fawkner	\$50,000	\$65,185
RD1210	DI	ALLARD ST - BRUNSWICK WEST; SMITH - DAWSON:BOTH CARRIAGEWAYS BRUNSWICK WEST	Roads	Area 003	Brunswick West	\$20,000	\$26,074
RD1211	DI	GARDINER ST - BRUNSWICK; ALBERT - VICTORIA:BOTH CARRIAGEWAYS BRUNSWICK	Roads	Area 002	Brunswick	\$15,000	\$19,555
RD1214	DI	PEARSON ST - BRUNSWICK WEST; NEWMAN - ALBION:RIGHT CARRIAGEWAY BRUNSWICK & BRUNSWICK WEST	Roads	Area 002	Brunswick	\$15,654	\$20,408
RD1214	DI	PEARSON ST - BRUNSWICK WEST; NEWMAN - ALBION:RIGHT CARRIAGEWAY - Part B	Roads	Area 003	Brunswick West	\$13,334	\$17,383
RD1215	DI	MERRI ST - BRUNSWICK; SYDNEY - CHARLES:BOTH CARRIAGEWAYS BRUNSWICK	Roads	Area 002	Brunswick	\$17,602	\$22,948
RD1216	DI	BYRON CRT - GLENROY; DEAD END - FRAN:BOTH CARRIAGEWAYS GLENROY	Roads	Area 011	Glenroy	\$10,296	\$13,423
RD1218	DI	BALMORAL AVE - PASCOE VALE; PRINCES - REYNARD:BOTH CARRIAGEWAYS PASCOE VALE SOUTH	Roads	Area 005	Pascoe Vale South	\$21,645	\$28,218



2015 DCP Number	Category	Removed Project Description	Project Type	Charging Area	Suburb	Original Cost	2022 \$ Cost
RD1220	DI	TURNBULL CRT - BRUNSWICK WEST; WAXMAN - DEAD END:BOTH CARRIAGEWAYS BRUNSWICK WEST	Roads	Area 003	Brunswick West	\$13,104	\$17,084
RD1221	DI	TATE ST - PASCOE VALE; KERNAN - DEAD END:BOTH CARRIAGEWAYS PASCOE VALE & PASCOE VALE SOUTH	Roads	Area 005	Pascoe Vale South	\$10,873	\$14,175
RD1221	DI	TATE ST - PASCOE VALE; KERNAN - DEAD END:BOTH CARRIAGEWAYS - Part B	Roads	Area 007	Pascoe Vale	\$2,387	\$3,112
RD1228	DI	ROW-REAR 32 HUDSON LANE COBURG	Roads	Area 004	Coburg	\$185,130	\$241,352
RD1229	DI	ROW-44 MUNRO LANE MUNRO - VICTORIA : BOTH CARRIAGEWAYS COBURG	Roads	Area 004	Coburg	\$212,443	\$276,960
RD1230	DI	SAMUEL PLACE ALBERT - EVANS : BOTH CARRIAGEWAYS BRUNSWICK	Roads	Area 002	Brunswick	\$92,660	\$120,800
RD1231	DI	ROW-184B/186 MUNRO LANE MUNRO - BELL : BOTH CARRIAGEWAYS COBURG	Roads	Area 004	Coburg	\$373,440	\$486,850
CF027	CI	FLEMING PARK PUBLIC TOILETS 47 to 51 ALBERT ST, BRUNSWICK	Community Facility	Area 001	Brunswick East/North Fitzroy	\$201,869	\$263,175
CF056	CI	FLEMING PARK-BOCCE 47 - 51 ALBERT ST BRUNSWICK EAST	Community Facility	Area 001	Brunswick East/North Fitzroy	\$114,443	\$149,198
CF057	CI	FLEMING PARK-BOWLS 47-51 ALBERT ST BRUNSWICK EAST	Community Facility	Area 001	Brunswick East/North Fitzroy	\$346,132	\$451,249
CF094	CI	JOHN PASCOE FAWKNER RESERVE CHANGE ROOMS EAST (between Pavilion and Social Rooms) OAK PARK	Community Facility	Area 007 Area 008 Area 011	Oak Park	\$202,650	\$264,193
CF078	CI	JOHN PASCOE FAWKNER RESERVE-PAVILLION EAST 1 FRANCIS ST OAK PARK	Community Facility	Area 007 Area 008 Area 011	Oak Park	\$37,485	\$48,869
CF088	CI	JOHN PASCOE FAWKNER RES-SOCIAL ROOMS EAST 1 FRANCIS ST OAK PARK	Community Facility	Area 007 Area 008 Area 011	Oak Park	\$294,000	\$383,285



2015 DCP Number	Category	Removed Project Description	Project Type	Charging Area	Suburb	Original Cost	2022 \$ Cost
CF090	CI	JOHN PASCOE FAWKNER RES-THERRY-WEST PAVILLION 1 FRANCIS ST OAK PARK	Community Facility	Area 007 Area 008 Area 011	Oak Park	\$391,440	\$510,316
CF103	CI	MCBRYDE ST RESERVEMOOMBA PARK-PAVILLION 276 MCBRYDE ST FAWKNER	Community Facility	Area 009	Fawkner	\$159,600	\$208,069
CF092	CI	PARKER RESERVE-BASEBALL 2 KEADY STREET COBURG NORTH	Community Facility	Area 006	Coburg North	\$140,490	\$183,155
CF030	CI	SHORE RESERVE PUBLIC TOILETS REYNARD STREET PASCOE VALE	Community Facility	Area 005	Pascoe Vale South	\$118,800	\$154,878
RD1232	DI	ROW-REAR 55 NEWMAN LANE REAR 27 NEWMAN - NEWMAN : BOTH CARRIAGEWAYS BRUNSWICK WEST	Roads	Area 003	Brunswick West	\$48,647	\$63,421
RD1237	DI	ROW-44/46 BARRY LANE BARRY - FALLON : BOTH CARRIAGEWAYS BRUNSWICK	Roads	Area 002	Brunswick	\$110,490	\$144,045
RD1238	DI	ROW-44/46 BARRY LANE REAR 24 MUNRO - MUNRO : BOTH CARRIAGEWAYS BRUNSWICK	Roads	Area 002	Brunswick	\$27,900	\$36,373
CF120	DI	GLENROY MEMORIAL KINDERGARTEN & MCMH 10 MURRELL STREET, GLENROY	Community Facility	Area 011	Glenroy	\$127,680	\$166,455
CF083	CI	SUMNER PARK SOCCER 3 ALISTER STREET NORTH FITZROY	Community Facility	Area 001	Brunswick East/North Fitzroy	\$294,000	\$383,285
CF038	CI	ALEX GILLON OVAL PAVILION AND SOCIAL CLUB 133A HOPE ST, BRUNSWICK	Community Facility	Area 002	Brunswick	\$1,212,015	\$1,580,092
CF076	DI	WYLIE RESERVE-PART OF DOG CLUB-TOILET 256-264 UNION ST BRUNSWICK	Community Facility	Area 003	Brunswick West	\$151,200	\$197,118
RD0548	DI	Claremont Street Whitton-Jackson Coburg North	Drainage	Area 006	Coburg North	\$150,000	\$195,554
RD1239	DI	ROW-2 BLAIR LANE BLAIR - MINNIE : BOTH CARRIAGEWAYS BRUNSWICK	Roads	Area 002	Brunswick	\$362,500	\$472,588



2015 DCP Number	Category	Removed Project Description	Project Type	Charging Area	Suburb	Original Cost	2022 \$ Cost
RD1240	DI	ROW-18/20 BLAIR LANE BLAIR - MINNIE : BOTH CARRIAGEWAYS BRUNSWICK	Roads	Area 002	Brunswick	\$354,960	\$462,758
RD1241	DI	ROW-118/120 LYGON ST RIGHT OF WAY 118 LYGON - BEND : BOTH CARRIAGEWAYS BRUNSWICK EAST	Roads	Area 001	Brunswick East/North Fitzroy	\$31,500	\$41,066
RD1243	DI	ROW-78 DE CARLE LANE DE CARLE - REAR 27 MITCHELL : BOTH CARRIAGEWAYS BRUNSWICK	Roads	Area 002	Brunswick	\$69,300	\$90,346
RD1246	DI	ROW-REAR 35 THE AVENUE LANE REAR 77 THE AVENUE - BARROW COBURG	Roads	Area 004	Coburg	\$182,400	\$237,793



## APPENDIX 3: 2022 DCP PROJECT LIST

DCP No	Category	Туре	2022DCP Project Location	Description	Suburb	Charging Area	Reference Document	2022 Cost
RD0059	DI	Roads	Edward Street. Clarke to John	Road Resurfacing	Brunswick East/North Fitzroy	Area 001	Same as shown in 2015 DCP project list	\$33,557
RD0713	DI	Roads	John Street. Miller to Miller	Road Resurfacing	Brunswick East/North Fitzroy	Area 001	Same as shown in 2015 DCP project list	\$22,032
RD0459	DI	Roads	Lygon Street. Barkly to Weston (Right Carriageway)	Road Resurfacing	Brunswick East/North Fitzroy	Area 001	Same as shown in 2015 DCP project list	\$21,263
RD1190	DI	Roads	Lygon Street. Barkly to Weston (Left Carriageway)	Road Resurfacing	Brunswick East/North Fitzroy	Area 001	Same as shown in 2015 DCP project list	\$41,360
RD0463	DI	Roads	Lygon Street. Brunswick to Barkly (Left Carriageway)	Road Resurfacing	Brunswick East/North Fitzroy	Area 001	Same as shown in 2015 DCP project list	\$30,529
RD0897	DI	Roads	Lygon Street. Blyth to Stewart (Right Carriageway)	Road Resurfacing	Brunswick East/North Fitzroy	Area 001	Same as shown in 2015 DCP project list	\$29,409
RD0442	DI	Roads	Lygon Street. Brunswick to Barkly (Right Carriageway)	Road Resurfacing	Brunswick East/North Fitzroy	Area 001	Same as shown in 2015 DCP project list	\$80,133
RD0699	DI	Roads	Lygon Street. Stewart to Albion (Right Carriageway)	Road Resurfacing	Brunswick East/North Fitzroy	Area 001	Same as shown in 2015 DCP project list	\$38,398
RD0899	DI	Roads	Lygon Street. Victoria to Blyth (Left Carriageway)	Road Resurfacing	Brunswick East/North Fitzroy	Area 001	Same as shown in 2015 DCP project list	\$21,263



DCP No	Category	Туре	2022DCP Project Location	Description	Suburb	Charging Area	Reference Document	2022 Cost
RD0918	DI	Roads	Lygon Street. Albert to Victoria (Left Carriageway)	Road Resurfacing	Brunswick East/North Fitzroy	Area 001	Same as shown in 2015 DCP project list	\$26,611
RD0859	DI	Roads	Lygon Street. Albert to Victoria (Right Carriageway)	Road Reconstruction	Brunswick East/North Fitzroy	Area 001	Same as shown in 2015 DCP project list	\$21,263
RD0912	DI	Roads	Lygon Street. Albert to Victoria (Right Carriageway)	Road Resurfacing	Brunswick East/North Fitzroy	Area 001	Same as shown in 2015 DCP project list	\$26,611
RD0666	DI	Roads	Lygon Street. Barkly to Weston (Right Carriageway)	Road Reconstruction	Brunswick East/North Fitzroy	Area 001	Same as shown in 2015 DCP project list	\$17,346
RD0900	DI	Roads	Lygon Street. Glenlyon to Pitt (Left Carriageway)	Road Resurfacing	Brunswick East/North Fitzroy	Area 001	Same as shown in 2015 DCP project list	\$26,281
RD0803	DI	Roads	Lygon Street. Glenlyon to Pitt (Right Carriageway)	Road Resurfacing	Brunswick East/North Fitzroy	Area 001	Same as shown in 2015 DCP project list	\$17,346
RD0906	DI	Roads	Lygon Street. Pitt to Albert (Left Carriageway) (Part A)	Road Resurfacing	Brunswick East/North Fitzroy	Area 001	Same as shown in 2015 DCP project list	\$17,493
RD0913	DI	Roads	Lygon Street. Pitt to Albert (Right Carriageway)	Road Resurfacing	Brunswick East/North Fitzroy	Area 001	Same as shown in 2015 DCP project list	\$21,915
RD1242	DI	Roads	Right of Way Methven Lane. Methven to rear 2 Jarvie	Laneway Reconstruction	Brunswick East/North Fitzroy	Area 001	Same as shown in 2015 DCP project list	\$228,146



DCP No	Category	Туре	2022DCP Project Location	Description	Suburb	Charging Area	Reference Document	2022 Cost
RD3017N	DI	Roads	Road Resurfacing Capital Works Program for Pascoe Vale	Road Resurfacing	Pascoe Vale	Area 007	Annual Road Reconstruction & Resurfacing Program Information Sheet, 2022-26 Council Budget	\$580,000
RD0827	DI	Roads	Albert Street. Sydney to Frith	Road Resurfacing	Brunswick	Area 002	Same as shown in 2015 DCP project list	\$33,717
RD0042	DI	Roads	Collier Crescent. Fallon to Barry	Road Resurfacing	Brunswick	Area 002	Same as shown in 2015 DCP project list	\$15,321
RD0493	DI	Roads	Drainage to Rear 23 to 35 Donald Street Rear Of Donald Street	Laneway Reconstruction	Brunswick	Area 002	Same as shown in 2015 DCP project list	\$230,236
RD0356	DI	Roads	Frederick Street. Albion to Mackenzie	Road Resurfacing	Brunswick	Area 002	Same as shown in 2015 DCP project list	\$26,074
RD0192	DI	Roads	Grant Street. Donald to Davies	Road Resurfacing	Brunswick	Area 002	Same as shown in 2015 DCP project list	\$14,042
RD0052	DI	Roads	Henkel Street. Alexander to Wendel	Road Resurfacing	Brunswick	Area 002	Same as shown in 2015 DCP project list	\$16,879
RD0050	DI	Roads	Horne Street. Edward to Glenlyon	Road Resurfacing	Brunswick	Area 002	Same as shown in 2015 DCP project list	\$37,404
RD0291	DI	Roads	Ingram Street. Ewing to Dead End	Road Reconstruction	Brunswick	Area 002	Same as shown in 2015 DCP project list	\$73,235



DCP No	Category	Туре	2022DCP Project Location	Description	Suburb	Charging Area	Reference Document	2022 Cost
RD0906	DI	Roads	Lygon Street. Pitt to Albert (Left Carriageway) (Part A)	Road Resurfacing	Brunswick East/North Fitzroy	Area 002	Same as shown in 2015 DCP project list	\$12,157
RD1244	DI	Roads	Right of Way 21 Grant Lane. Grant to Rear 23 Grant	Laneway Reconstruction	Brunswick	Area 002	Same as shown in 2015 DCP project list	\$40,049
RD1236	DI	Roads	Right of Way 24 Ford Lane. 62 Hope to rear 25 Osborne	Laneway Reconstruction	Brunswick	Area 002	Same as shown in 2015 DCP project list	\$233,491
RD1235	DI	Roads	Right of Way 26 Austral Lane. Rear 26 Austral to rear 2 Austral	Laneway Reconstruction	Brunswick	Area 002	Same as shown in 2015 DCP project list	\$287,464
RD1234	DI	Roads	Right of Way rear 44 Cliff Lane. Wendel to rear 28 Cliff	Laneway Reconstruction	Brunswick	Area 002	Same as shown in 2015 DCP project list	\$230,362
RD0807	DI	Roads	Sheffield Street. Pearson to Dead End (Part A)	Road Resurfacing	Brunswick	Area 002	Same as shown in 2015 DCP project list	\$12,273
RD1208	DI	Roads	Anselm Grove. A'Beckett to Pascoe Vale	Road Reconstruction	Glenroy	Area 011	Same as shown in 2015 DCP project list	\$26,074
RD0942	DI	Roads	French Street. Dawson to Williams	Road Resurfacing	Coburg North	Area 006	Same as shown in 2015 DCP project list	\$19,168
RD0937	DI	Roads	Ila Street. West to Farview (Part A)	Road Resurfacing	Glenroy	Area 010	Same as shown in 2015 DCP project list	\$4,723



DCP No	Category	Туре	2022DCP Project Location	Description	Suburb	Charging Area	Reference Document	2022 Cost
RD3016N	DI	Roads	Road Resurfacing Capital Works Program for Pascoe Vale South	Road Resurfacing	Pascoe Vale South	Area 005	Annual Road Reconstruction & Resurfacing Program Information Sheet, 2022-26 Council Budget	\$300,000
RD3015N	DI	Roads	Road Resurfacing Capital Works Program for Coburg	Road Resurfacing	Coburg	Area 004	Annual Road Reconstruction & Resurfacing Program Information Sheet, 2022-26 Council Budget	\$300,000
RD3014N	DI	Roads	Road Resurfacing Capital Works Program for Brunswick	Road Resurfacing	Brunswick	Area 002	Annual Road Reconstruction & Resurfacing Program Information Sheet, 2022-26 Council Budget	\$200,000
RD3013N	DI	Roads	Footpath Renewal Capital Works Program for Gowanbrae and Tullamarine	Footpath Renewal	Gowanbrae/Tullamarine	Area 012	Annual Road Reconstruction & Resurfacing Program Information Sheet, 2022-26 Council Budget	\$62,000
RD3012N	DI	Roads	Footpath Renewal Capital Works Program for Fawkner	Footpath Renewal	Fawkner	Area 009	Annual Road Reconstruction & Resurfacing Program Information Sheet, 2022-26 Council Budget	\$300,000



DCP No	Category	Туре	2022DCP Project Location	Description	Suburb	Charging Area	Reference Document	2022 Cost
RD3011N	DI	Roads	Footpath Renewal Capital Works Program for Oak Park	Footpath Renewal	Oak Park	Area 008	Annual Road Reconstruction & Resurfacing Program Information Sheet, 2022-26 Council Budget	\$100,000
RD3010N	DI	Roads	Footpath Renewal Capital Works Program for Pascoe Vale	Footpath Renewal	Pascoe Vale	Area 007	Annual Road Reconstruction & Resurfacing Program Information Sheet, 2022-26 Council Budget	\$790,000
RD3009N	DI	Roads	Footpath Renewal Capital Works Program for Pascoe Vale South	Footpath Renewal	Pascoe Vale South	Area 005	Annual Road Reconstruction & Resurfacing Program Information Sheet, 2022-26 Council Budget	\$500,000
RD0841	DI	Roads	Albion Street. Moonee to Change of Seal	Road Resurfacing	Brunswick West	Area 003	Same as shown in 2015 DCP project list	\$34,068
RD0467	DI	Roads	Collings Street. Dead End to Temple	Road Resurfacing	Brunswick West	Area 003	Same as shown in 2015 DCP project list	\$33,354
RD0032	DI	Roads	Coral Street. Perrett to Dead End	Road Reconstruction	Brunswick West	Area 003	Same as shown in 2015 DCP project list	\$52,148
RD0484	DI	Roads	Cumming Street. Bent to Melville	Road Resurfacing	Brunswick West	Area 003	Same as shown in 2015 DCP project list	\$46,624



DCP No	Category	Туре	2022DCP Project Location	Description	Suburb	Charging Area	Reference Document	2022 Cost
RD0364	DI	Roads	Egginton Street. Hope to Block 2	Road Resurfacing	Brunswick West	Area 003	Same as shown in 2015 DCP project list	\$27,324
RD0061	DI	Roads	Hope Street. Henderson to Dead End	Road Resurfacing	Brunswick West	Area 003	Same as shown in 2015 DCP project list	\$15,897
RD0323	DI	Roads	Howson Street. Collier to Dawson	Road Resurfacing	Brunswick West	Area 003	Same as shown in 2015 DCP project list	\$19,980
RD0321	DI	Roads	Owen Street. Dead End to Collings	Road Resurfacing	Brunswick West	Area 003	Same as shown in 2015 DCP project list	\$17,922
RD0301	DI	Roads	Perrett Street. Moreland to Dead End	Road Reconstruction	Brunswick West	Area 003	Same as shown in 2015 DCP project list	\$456,292
RD1233	DI	Roads	Right of Way 55 Newman Lane. 55 Newman to Straw	Laneway Reconstruction	Brunswick West	Area 003	Same as shown in 2015 DCP project list	\$556,154
RD0807	DI	Roads	Sheffield Street. Pearson to Dead End (Part A)	Road Resurfacing	Brunswick	Area 003	Same as shown in 2015 DCP project list	\$4,313
RD0327	DI	Roads	Temple Street. Hunter to Smith	Road Resurfacing	Brunswick West	Area 003	Same as shown in 2015 DCP project list	\$28,896
RD0937	DI	Roads	lla Street. West to Farview (Part A)	Road Resurfacing	Glenroy	Area 011	Same as shown in 2015 DCP project list	\$20,139
RD0935	DI	Roads	Davies Street. Surrey to Gloucester	Road Resurfacing	Hadfield	Area 010	Same as shown in 2015 DCP project list	\$26,143



DCP No	Category	Туре	2022DCP Project Location	Description	Suburb	Charging Area	Reference Document	2022 Cost
RD0026	DI	Roads	Armstrong Street Batman to Ross Coburg	Road Reconstruction	Coburg	Area 004	Same as shown in 2015 DCP project list	\$228,146
RD0458	DI	Roads	The Avenue. Nicholson to Dead End	Road Resurfacing	Coburg	Area 004	Same as shown in 2015 DCP project list	\$70,399
RD0036	DI	Roads	Batman Avenue. Gaffney to Ryan	Road Reconstruction	Coburg	Area 004	Same as shown in 2015 DCP project list	\$78,221
RD1195	DI	Roads	Beckley Street. Crozier to Grant	Road Reconstruction	Coburg	Area 004	Same as shown in 2015 DCP project list	\$391,107
RD0288	DI	Roads	Belgrave Street. Harding to Bell	Road Reconstruction	Coburg	Area 004	Same as shown in 2015 DCP project list	\$586,661
RD0615	DI	Roads	Blair Street. De Carle to BarRight of Way	Road Resurfacing	Coburg	Area 004	Same as shown in 2015 DCP project list	\$221,228
RD0606	DI	Roads	Bruce Street. Munro to Reynard	Road Resurfacing	Coburg	Area 004	Same as shown in 2015 DCP project list	\$52,148
RD0085	DI	Roads	Butler Grove. The Grove to Rennie	Road Resurfacing	Coburg	Area 004	Same as shown in 2015 DCP project list	\$36,206
RD0329	DI	Roads	Clifton Grove. Murray to Bell	Road Resurfacing	Coburg	Area 004	Same as shown in 2015 DCP project list	\$30,540
RD0332	DI	Roads	Clifton Grove. O'Hea to Murray	Road Resurfacing	Coburg	Area 004	Same as shown in 2015 DCP project list	\$27,303



DCP No	Category	Туре	2022DCP Project Location	Description	Suburb	Charging Area	Reference Document	2022 Cost
RD0025	DI	Roads	Coburg Street. Change of Width to Walsh	Road Reconstruction	Coburg	Area 004	Same as shown in 2015 DCP project list	\$195,554
RD0024	DI	Roads	Coburg Street. Hardwick to Change of Width	Road Reconstruction	Coburg	Area 004	Same as shown in 2015 DCP project list	\$52,148
RD0018	DI	Roads	Coburg Street. Rennie to Hardwick	Road Reconstruction	Coburg	Area 004	Same as shown in 2015 DCP project list	\$228,146
RD1192	DI	Roads	Cole Crescent. Grant to Crozier	Road Reconstruction	Coburg	Area 004	Same as shown in 2015 DCP project list	\$456,292
RD0430	DI	Roads	Cole Crescent Harding to Grant Coburg	Road Reconstruction	Coburg	Area 004	Same as shown in 2015 DCP project list	\$260,738
RD0482	DI	Roads	Craigrossie Avenue. Glencairn to Wattle	Road Resurfacing	Coburg	Area 004	Same as shown in 2015 DCP project list	\$338,959
RD0181	DI	Roads	Crozier Street. Cole to Nicholson	Road Reconstruction	Coburg	Area 004	Same as shown in 2015 DCP project list	\$183,168
RD1196	DI	Roads	Dare Street. Edward to Rennie	Road Reconstruction	Coburg	Area 004	Same as shown in 2015 DCP project list	\$286,812
RD0170	DI	Roads	Davis Street. Munro to Bell	Road Reconstruction	Coburg	Area 004	Same as shown in 2015 DCP project list	\$521,476
RD0167	DI	Roads	Devon Avenue. Moreland to Lever	Road Reconstruction	Coburg	Area 004	Same as shown in 2015 DCP project list	\$667,543



DCP No	Category	Туре	2022DCP Project Location	Description	Suburb	Charging Area	Reference Document	2022 Cost
RD1193	DI	Roads	Edward Street. Chambers to Sydney	Road Reconstruction	Coburg	Area 004	Same as shown in 2015 DCP project list	\$521,476
RD0173	DI	Roads	Franklin Street. Hardwick to Rennie	Road Reconstruction	Coburg	Area 004	Same as shown in 2015 DCP project list	\$195,554
RD0183	DI	Roads	Glenora Avenue. Carlisle to Rennie	Road Reconstruction	Coburg	Area 004	Same as shown in 2015 DCP project list	\$395,206
RD0306	DI	Roads	Glenora Avenue. Harding to Carlisle	Road Reconstruction	Coburg	Area 004	Same as shown in 2015 DCP project list	\$271,168
RD0837	DI	Roads	Gordon Street. Munro to Bell	Road Resurfacing	Coburg	Area 004	Same as shown in 2015 DCP project list	\$65,185
RD0015	DI	Roads	Kelson Street. Munro to Victoria	Road Reconstruction	Coburg	Area 004	Same as shown in 2015 DCP project list	\$258,131
RD0220	DI	Roads	Lygon Street. Moreland to Blair	Road Resurfacing	Coburg	Area 004	Same as shown in 2015 DCP project list	\$77,995
RD0021	DI	Roads	Merribell Avenue. Nicholson to Edna	Road Reconstruction	Coburg	Area 004	Same as shown in 2015 DCP project list	\$430,218
RD0470	DI	Roads	Murray Street. Lonsdale to Montefiore	Road Resurfacing	Coburg	Area 004	Same as shown in 2015 DCP project list	\$65,185
RD0469	DI	Roads	Murray Street. Montefiore to Sussex (Part A)	Road Resurfacing	Coburg	Area 004	Same as shown in 2015 DCP project list	\$44,847



DCP No	Category	Туре	2022DCP Project Location	Description	Suburb	Charging Area	Reference Document	2022 Cost
RD0318	DI	Roads	Norman Street. Sydney to Cameron	Road Resurfacing	Coburg	Area 004	Same as shown in 2015 DCP project list	\$21,965
RD0650	DI	Roads	Queen Street. Moreland to Lever	Road Reconstruction	Coburg	Area 004	Same as shown in 2015 DCP project list	\$302,000
RD0289	DI	Roads	Rogers Street. Ross to Dead End	Road Reconstruction	Coburg	Area 004	Same as shown in 2015 DCP project list	\$260,086
RD0570	DI	Roads	Rolls Street. Rennie to Hardwick	Road Reconstruction	Coburg	Area 004	Same as shown in 2015 DCP project list	\$391,107
RD0668	DI	Roads	Rose Street. Brearley to Bell	Road Reconstruction	Coburg	Area 004	Same as shown in 2015 DCP project list	\$37,765
RD0597	DI	Roads	Rose Street. Princes to Brearley	Road Resurfacing	Coburg	Area 004	Same as shown in 2015 DCP project list	\$39,111
RD0029	DI	Roads	Ross Street. Gaffney to Rogers	Road Reconstruction	Coburg	Area 004	Same as shown in 2015 DCP project list	\$260,738
RD1245	DI	Roads	Right of Way 2/4 Rennie Lane. Rennie to The Grove	Laneway Reconstruction	Coburg	Area 004	Same as shown in 2015 DCP project list	\$228,446
RD1227	DI	Roads	Right of Way 260/262 Reynard Lane. Reynard to Munro	Laneway Reconstruction	Coburg	Area 004	Same as shown in 2015 DCP project list	\$591,549
RD1197	DI	Roads	Right of Way 82 Moore Lane. East to Nicholson	Laneway Reconstruction	Coburg	Area 004	Same as shown in 2015 DCP project list	\$91,258



DCP No	Category	Туре	2022DCP Project Location	Description	Suburb	Charging Area	Reference Document	2022 Cost
RD0027	DI	Roads	Ryan Street. Ross to Batman	Road Reconstruction	Coburg	Area 004	Same as shown in 2015 DCP project list	\$169,480
RD0051	DI	Roads	Soudan Street. Sussex to Cramer (Part A)	Road Resurfacing	Coburg	Area 004	Same as shown in 2015 DCP project list	\$24,399
RD0043	DI	Roads	Sutherland Street. Murray to O'Hea	Road Resurfacing	Coburg	Area 004	Same as shown in 2015 DCP project list	\$37,759
RD0001	DI	Roads	The Coburg Initiative	Streetscape Upgrades	Coburg	Area 004	Same as shown in 2015 DCP project list	\$5,214,760
RD0175	DI	Roads	The Avenue. De Carle to BarRight of Way	Road Reconstruction	Coburg	Area 004	Same as shown in 2015 DCP project list	\$782,214
RD0182	DI	Roads	The Avenue. Dead End to De Carle	Road Reconstruction	Coburg	Area 004	Same as shown in 2015 DCP project list	\$156,443
RD0035	DI	Roads	The Grove. De Carle to BarRight of Way	Road Reconstruction	Coburg	Area 004	Same as shown in 2015 DCP project list	\$977,768
RD0166	DI	Roads	The Grove. Nicholson to Dead End	Road Reconstruction	Coburg	Area 004	Same as shown in 2015 DCP project list	\$391,107
RD0168	DI	Roads	The Grove. Sydney to De Carle	Road Reconstruction	Coburg	Area 004	Same as shown in 2015 DCP project list	\$305,333
RD0077	DI	Roads	Walsh Street. Chambers to Sydney	Road Resurfacing	Coburg	Area 004	Same as shown in 2015 DCP project list	\$81,543



DCP No	Category	Туре	2022DCP Project Location	Description	Suburb	Charging Area	Reference Document	2022 Cost
RD0215	DI	Roads	Walsh Street. Patterson to BarRight of Way	Road Resurfacing	Coburg	Area 004	Same as shown in 2015 DCP project list	\$13,037
RD0294	DI	Roads	Waterfield Street. Bell to Victoria	Road Reconstruction	Coburg	Area 004	Same as shown in 2015 DCP project list	\$651,845
RD0920	DI	Roads	Murray Street. McDougall to William	Road Resurfacing	Fawkner	Area 009	Same as shown in 2015 DCP project list	\$33,388
RD0917	DI	Roads	Dickinson Street. Walter to Middle	Road Resurfacing	Hadfield	Area 010	Same as shown in 2015 DCP project list	\$28,540
RD0915	DI	Roads	Glengyle Street. Nicholson to Kirkby	Road Resurfacing	Coburg	Area 004	Same as shown in 2015 DCP project list	\$17,236
RD0898	DI	Roads	Moonee Boulevard. Cross to Valley	Road Resurfacing	Glenroy	Area 011	Same as shown in 2015 DCP project list	\$46,641
RD3008N	DI	Roads	Footpath Renewal Capital Works Program for Coburg	Footpath Renewal	Coburg	Area 004	Annual Road Reconstruction & Resurfacing Program Information Sheet, 2022-26 Council Budget	\$350,000
RD3007N	DI	Roads	Footpath Renewal Capital Works Program for Brunswick West	Footpath Renewal	Brunswick West	Area 003	Annual Road Reconstruction & Resurfacing Program Information Sheet, 2022-26 Council Budget	\$110,000



DCP No	Category	Туре	2022DCP Project Location	Description	Suburb	Charging Area	Reference Document	2022 Cost
RD3006N	DI	Roads	Footpath Renewal Capital Works Program for Brunswick	Footpath Renewal	Brunswick	Area 002	Annual Road Reconstruction & Resurfacing Program Information Sheet, 2022-26 Council Budget	\$900,000
RD3005N	DI	Roads	Footpath Renewal Capital Works Program for Brunswick East and North Fitzroy	Footpath Renewal	Brunswick East/North Fitzroy	Area 001	Annual Road Reconstruction & Resurfacing Program Information Sheet, 2022-26 Council Budget	\$400,000
RD3002N	DI	Roads	O'hea Street. Bishop to Sussex	Road Reconstruction	Coburg	Area 004	Annual Road Reconstruction & Resurfacing Program Information Sheet, 2022-26 Council Budget	\$632,000
RD3001N	DI	Roads	Baxter Street. Sydney to Railway	Road Reconstruction	Coburg	Area 004	Annual Road Reconstruction & Resurfacing Program Information Sheet, 2022-26 Council Budget	\$380,000
RD3000N	DI	Roads	Beccles Street. Anderson to Lowson	Road Reconstruction	Fawkner	Area 009	Annual Road Reconstruction & Resurfacing Program Information Sheet, 2022-26 Council Budget	\$777,150



DCP No	Category	Туре	2022DCP Project Location	Description	Suburb	Charging Area	Reference Document	2022 Cost
RD2052N	DI	Roads	Orvieto Street. Mashoobra to Marama	Road Resurfacing	Coburg North	Area 006	Annual Road Reconstruction & Resurfacing Program Information Sheet, 2022-26 Council Budget	\$32,980
RD2051N	DI	Roads	Mehegan Avenue. Peterson to Claremont	Road Resurfacing	Coburg North	Area 006	Annual Road Reconstruction & Resurfacing Program Information Sheet, 2022-26 Council Budget	\$26,040
RD2049N	DI	Roads	Mathieson Street. Manly to Dead End	Road Resurfacing	Coburg North	Area 006	Annual Road Reconstruction & Resurfacing Program Information Sheet, 2022-26 Council Budget	\$43,470
RD2048N	DI	Roads	Gould Street. Spry to Keady	Road Resurfacing	Coburg North	Area 006	Annual Road Reconstruction & Resurfacing Program Information Sheet, 2022-26 Council Budget	\$29,900
RD2047N	DI	Roads	Carr Street. Sydney to Convent	Road Resurfacing	Coburg North	Area 006	Annual Road Reconstruction & Resurfacing Program Information Sheet, 2022-26 Council Budget	\$28,275



DCP No	Category	Туре	2022DCP Project Location	Description	Suburb	Charging Area	Reference Document	2022 Cost
RD2046N	DI	Roads	Nola Street. Newlands to Dead End	Road Resurfacing	Coburg North	Area 006	Annual Road Reconstruction & Resurfacing Program Information Sheet, 2022-26 Council Budget	\$20,313
RD2045N	DI	Roads	Charles Street. Dawson roundabout to Williams	Road Resurfacing	Coburg North	Area 006	Annual Road Reconstruction & Resurfacing Program Information Sheet, 2022-26 Council Budget	\$37,800
RD2044N	DI	Roads	Charles Street. Mercier to Dawson roundabout	Road Resurfacing	Coburg North	Area 006	Annual Road Reconstruction & Resurfacing Program Information Sheet, 2022-26 Council Budget	\$40,293
RD2043N	DI	Roads	Mantell Street. Williams to McDonald	Road Resurfacing	Coburg North	Area 006	Annual Road Reconstruction & Resurfacing Program Information Sheet, 2022-26 Council Budget	\$24,650
RD2041N	DI	Roads	Boyne Street. Elizabeth to east end of Ballard	Road Resurfacing	Coburg North	Area 006	Annual Road Reconstruction & Resurfacing Program Information Sheet, 2022-26 Council Budget	\$46,905



DCP No	Category	Туре	2022DCP Project Location	Description	Suburb	Charging Area	Reference Document	2022 Cost
RD2040N	DI	Roads	Boyne Street. East end of Ballard to west end of Ronald	Road Resurfacing	Coburg North	Area 006	Annual Road Reconstruction & Resurfacing Program Information Sheet, 2022-26 Council Budget	\$44,398
RD2039N	DI	Roads	Dawson Street. Bakers to French	Road Resurfacing	Coburg North	Area 006	Annual Road Reconstruction & Resurfacing Program Information Sheet, 2022-26 Council Budget	\$52,260
RD2038N	DI	Roads	Hossack Avenue. Gaffney to Charles	Road Resurfacing	Coburg North	Area 006	Annual Road Reconstruction & Resurfacing Program Information Sheet, 2022-26 Council Budget	\$50,370
RD2037N	DI	Roads	Catherine Street. Bakers Road to Change Of Width	Road Resurfacing	Coburg North	Area 006	Annual Road Reconstruction & Resurfacing Program Information Sheet, 2022-26 Council Budget	\$28,275
RD2033N	DI	Roads	Claremont Street. Jackson to Elizabeth	Road Resurfacing	Coburg North	Area 006	Annual Road Reconstruction & Resurfacing Program Information Sheet, 2022-26 Council Budget	\$35,670



DCP No	Category	Туре	2022DCP Project Location	Description	Suburb	Charging Area	Reference Document	2022 Cost
RD2032N	DI	Roads	Marama Street. Orvieto to Boundary	Road Resurfacing	Coburg North	Area 006	Annual Road Reconstruction & Resurfacing Program Information Sheet, 2022-26 Council Budget	\$35,880
RD2029N	DI	Roads	Jackson Parade. Boyne to Boyd	Road Resurfacing	Coburg North	Area 006	Annual Road Reconstruction & Resurfacing Program Information Sheet, 2022-26 Council Budget	\$41,180
RD2027N	DI	Roads	Borang Street. Mathieson to Dead End	Road Resurfacing	Coburg North	Area 006	Annual Road Reconstruction & Resurfacing Program Information Sheet, 2022-26 Council Budget	\$17,160
RD2015N	DI	Roads	Sussex Street. Boundary to South	Road Resurfacing	Pascoe Vale	Area 007	Annual Road Reconstruction & Resurfacing Program Information Sheet, 2022-26 Council Budget	\$84,150
RD2014N	DI	Roads	Strachan Street. Pascoe Vale to Station	Road Resurfacing	Oak Park	Area 008	Annual Road Reconstruction & Resurfacing Program Information Sheet, 2022-26 Council Budget	\$21,735



DCP No	Category	Туре	2022DCP Project Location	Description	Suburb	Charging Area	Reference Document	2022 Cost
RD2013N	DI	Roads	Station Road. Kiama to Cartwright	Road Resurfacing	Oak Park	Area 008	Annual Road Reconstruction & Resurfacing Program Information Sheet, 2022-26 Council Budget	\$60,775
RD2012N	DI	Roads	Lex Grove. Grevillia to Nerissa	Road Resurfacing	Oak Park	Area 008	Annual Road Reconstruction & Resurfacing Program Information Sheet, 2022-26 Council Budget	\$49,120
RD2010N	DI	Roads	Victoria Street. Pascoe Vale to Sim	Road Resurfacing	Oak Park	Area 008	Annual Road Reconstruction & Resurfacing Program Information Sheet, 2022-26 Council Budget	\$22,263
RD2009N	DI	Roads	Murphy Street. Marie to Xavier	Road Resurfacing	Oak Park	Area 008	Annual Road Reconstruction & Resurfacing Program Information Sheet, 2022-26 Council Budget	\$18,688
RD1383N	DI	Roads	Paisley Court. Bluebell to Dead End	Road Reconstruction	Gowanbrae/Tullamarine	Area 012	Annual Road Reconstruction & Resurfacing Program Information Sheet, 2022-26 Council Budget	\$180,500



DCP No	Category	Туре	2022DCP Project Location	Description	Suburb	Charging Area	Reference Document	2022 Cost
RD0157	DI	Roads	Derby Street to Turner Street	Alteration to roundabout and for pedestrian movements	Pascoe Vale South	Area 005	Same as shown in 2015 DCP project list	\$22,684
RD0212	DI	Roads	Coonans Road. Lothair to Woodlands	Road Resurfacing	Pascoe Vale South	Area 005	Same as shown in 2015 DCP project list	\$117,036
RD0221	DI	Roads	Coonans Road. Parkstone to Reynard	Road Resurfacing	Pascoe Vale South	Area 005	Same as shown in 2015 DCP project list	\$100,902
RD0209	DI	Roads	Coonans Road. Woodlands to Parkstone	Road Resurfacing	Pascoe Vale South	Area 005	Same as shown in 2015 DCP project list	\$90,400
RD0431	DI	Roads	Daphne Street. Waratah to O'Hea (Part A)	Road Reconstruction	Pascoe Vale South	Area 005	Same as shown in 2015 DCP project list	\$54,755
RD0434	DI	Roads	Dickens Street. Woodlands to Parkstone	Road Reconstruction	Pascoe Vale South	Area 005	Same as shown in 2015 DCP project list	\$195,554
RD0033	DI	Roads	Disraeli Grove. Louisville to Walhalla	Road Reconstruction	Pascoe Vale South	Area 005	Same as shown in 2015 DCP project list	\$456,292
RD0207	DI	Roads	Hackett Street. Bell to Greenbank	Road Resurfacing	Pascoe Vale South	Area 005	Same as shown in 2015 DCP project list	\$23,744
RD0229	DI	Roads	Hackett Street. Greenbank to Thistle	Road Resurfacing	Pascoe Vale South	Area 005	Same as shown in 2015 DCP project list	\$16,948
RD1201	DI	Roads	Kathleen Street. Woodlands to Ellenvale	Road Reconstruction	Pascoe Vale South	Area 005	Same as shown in 2015 DCP project list	\$391,107



DCP No	Category	Туре	2022DCP Project Location	Description	Suburb	Charging Area	Reference Document	2022 Cost
RD0788	DI	Roads	Langtree Avenue. Lothair to Woodlands	Road Reconstruction	Pascoe Vale South	Area 005	Same as shown in 2015 DCP project list	\$174,694
RD0793	DI	Roads	Marsden Avenue. Dead End to Wadham	Road Reconstruction	Pascoe Vale South	Area 005	Same as shown in 2015 DCP project list	\$231,568
RD0219	DI	Roads	McKeon Avenue. Dead End to Hillview	Road Resurfacing	Pascoe Vale South	Area 005	Same as shown in 2015 DCP project list	\$13,037
RD0464	DI	Roads	Mitchell Parade. Hackett to Thistle	Road Resurfacing	Pascoe Vale South	Area 005	Same as shown in 2015 DCP project list	\$26,074
RD0476	DI	Roads	Mitchell Parade. Le Cateau to Vaux	Road Resurfacing	Pascoe Vale South	Area 005	Same as shown in 2015 DCP project list	\$39,111
RD0483	DI	Roads	Mitchell Parade. Reynard to Le Cateau	Road Resurfacing	Pascoe Vale South	Area 005	Same as shown in 2015 DCP project list	\$39,111
RD0791	DI	Roads	Mitchell Parade. Thistle to Bell	Road Reconstruction	Pascoe Vale South	Area 005	Same as shown in 2015 DCP project list	\$319,115
RD0433	DI	Roads	Mitchell Parade. Vaux to Hackett	Road Reconstruction	Pascoe Vale South	Area 005	Same as shown in 2015 DCP project list	\$76,266
RD0227	DI	Roads	Moascar Street. Mitchell to Gallipoli	Road Resurfacing	Pascoe Vale South	Area 005	Same as shown in 2015 DCP project list	\$26,074
RD0469	DI	Roads	Murray Street. Montefiore to Sussex (Part A)	Road Resurfacing	Coburg	Area 005	Same as shown in 2015 DCP project list	\$7,301



DCP No	Category	Туре	2022DCP Project Location	Description	Suburb	Charging Area	Reference Document	2022 Cost
RD0218	DI	Roads	Northgate Street. Bolingbroke to O'Hea	Road Resurfacing	Pascoe Vale South	Area 005	Same as shown in 2015 DCP project list	\$22,609
RD0706	DI	Roads	Northgate Street. O'Hea to Cleve	Road Resurfacing	Pascoe Vale South	Area 005	Same as shown in 2015 DCP project list	\$15,524
RD0180	DI	Roads	O'Hea Street. Northgate to Burgundy (Part A)	Road Reconstruction	Pascoe Vale South	Area 005	Same as shown in 2015 DCP project list	\$122,547
RD0030	DI	Roads	Prendergast Street. Walhalla to Louisville	Road Reconstruction	Pascoe Vale South	Area 005	Same as shown in 2015 DCP project list	\$521,476
RD0846	DI	Roads	Reynard Street. Winifred to Lemnos	Road Resurfacing	Pascoe Vale South	Area 005	Same as shown in 2015 DCP project list	\$30,974
RD0293	DI	Roads	Somali Street. Gallipoli to Reynolds	Road Reconstruction	Pascoe Vale South	Area 005	Same as shown in 2015 DCP project list	\$260,738
RD0051	DI	Roads	Soudan Street. Sussex to Cramer (Part A)	Road Resurfacing	Coburg	Area 005	Same as shown in 2015 DCP project list	\$3,972
RD0020	DI	Roads	Springhall Parade. Brearley to Bell	Road Reconstruction	Pascoe Vale South	Area 005	Same as shown in 2015 DCP project list	\$391,107
RD0023	DI	Roads	Springhall Parade. Princes to Brearley	Road Reconstruction	Pascoe Vale South	Area 005	Same as shown in 2015 DCP project list	\$391,107
RD1213	DI	Roads	The Boulevard. Henley to Dead End	Road Resurfacing	Pascoe Vale South	Area 005	Same as shown in 2015 DCP project list	\$17,250



DCP No	Category	Туре	2022DCP Project Location	Description	Suburb	Charging Area	Reference Document	2022 Cost
RD0474	DI	Roads	Thistle Street. Hackett to Mitchell	Road Resurfacing	Pascoe Vale South	Area 005	Same as shown in 2015 DCP project list	\$13,037
RD0436	DI	Roads	Vaux Street. Reynolds to Gallipoli	Road Reconstruction	Pascoe Vale South	Area 005	Same as shown in 2015 DCP project list	\$195,554
RD0576	DI	Roads	Wadham Street. Winona to Dead End	Road Reconstruction	Pascoe Vale South	Area 005	Same as shown in 2015 DCP project list	\$195,554
RD0670	DI	Roads	Waverley Parade. Brearley to Bell	Road Reconstruction	Pascoe Vale South	Area 005	Same as shown in 2015 DCP project list	\$356,820
RD0081	DI	Roads	Wentworth Avenue. Brentwood to Dead End North	Road Resurfacing	Pascoe Vale South	Area 005	Same as shown in 2015 DCP project list	\$41,066
RD0468	DI	Roads	Westgate Street. Anderson to Cumberland	Road Resurfacing	Pascoe Vale South	Area 005	Same as shown in 2015 DCP project list	\$39,111
RD0790	DI	Roads	Winona Grove. Wadham to Dead End	Road Reconstruction	Pascoe Vale South	Area 005	Same as shown in 2015 DCP project list	\$383,741
RD0481	DI	Roads	Greenbank Crescent. Divided Road to Bell	Road Resurfacing	Pascoe Vale South	Area 005	Same as shown in 2015 DCP project list	\$20,859
RD0860	DI	Roads	Jukes Road. William to Minona	Road Reconstruction	Fawkner	Area 009	Same as shown in 2015 DCP project list	\$52,376
RD0594	DI	Roads	Boyd Crescent. Claremont to Jackson	Road Resurfacing	Coburg North	Area 006	Same as shown in 2015 DCP project list	\$32,592



DCP No	Category	Туре	2022DCP Project Location	Description	Suburb	Charging Area	Reference Document	2022 Cost
RD0610	DI	Roads	Carr Street. Convent to De Chene	Road Resurfacing	Coburg North	Area 006	Same as shown in 2015 DCP project list	\$45,629
RD0663	DI	Roads	Carr Street. De Chene to De Chene	Road Reconstruction	Coburg North	Area 006	Same as shown in 2015 DCP project list	\$130,369
RD0679	DI	Roads	Galeka Street. Boundary to Orvieto	Road Reconstruction	Coburg North	Area 006	Same as shown in 2015 DCP project list	\$182,647
RD0214	DI	Roads	Glyndon Avenue. Delta to Shorts	Road Resurfacing	Coburg North	Area 006	Same as shown in 2015 DCP project list	\$21,524
RD0198	DI	Roads	Goleen Street. Sydney to Dead End	Road Resurfacing	Coburg North	Area 006	Same as shown in 2015 DCP project list	\$36,503
RD0789	DI	Roads	Lorensen Avenue. Orvieto to Dead End	Road Reconstruction	Coburg North	Area 006	Same as shown in 2015 DCP project list	\$83,273
RD0296	DI	Roads	Morris Street. McMahons to De Chene	Road Reconstruction	Coburg North	Area 006	Same as shown in 2015 DCP project list	\$260,738
RD0794	DI	Roads	Norris Street. Dead End to Shorts	Road Reconstruction	Coburg North	Area 006	Same as shown in 2015 DCP project list	\$176,448
RD0563	DI	Roads	Plaisted Street. Sydney to Bain	Road Reconstruction	Coburg North	Area 006	Same as shown in 2015 DCP project list	\$123,851
RD0593	DI	Roads	Ronald Street. Boyne to Boyne	Road Resurfacing	Coburg North	Area 006	Same as shown in 2015 DCP project list	\$65,185



DCP No	Category	Туре	2022DCP Project Location	Description	Suburb	Charging Area	Reference Document	2022 Cost
RD0325	DI	Roads	Smith Street. Fame to Bakers	Road Resurfacing	Coburg North	Area 006	Same as shown in 2015 DCP project list	\$16,061
RD0774	DI	Roads	Spry Street. Sydney to Gould	Road Reconstruction	Coburg North	Area 006	Same as shown in 2015 DCP project list	\$260,738
RD0772	DI	Roads	Trade Place. Newlands to Dead End	Road Reconstruction	Coburg North	Area 006	Same as shown in 2015 DCP project list	\$84,860
RD0600	DI	Roads	Ulm Street. Pallett to Guilfoyle	Road Resurfacing	Coburg North	Area 006	Same as shown in 2015 DCP project list	\$27,846
RD1203	DI	Roads	Whitton Parade. Outlook to Boyne	Road Reconstruction	Coburg North	Area 006	Same as shown in 2015 DCP project list	\$286,812
RD1202	DI	Roads	Whitton Parade. Peterson to Outlook	Road Reconstruction	Coburg North	Area 006	Same as shown in 2015 DCP project list	\$338,959
RD0842	DI	Roads	Middle Street. David to Davies	Road Resurfacing	Hadfield	Area 010	Same as shown in 2015 DCP project list	\$69,438
RD0834	DI	Roads	Melbourne Avenue. Salisbury to Granville	Road Resurfacing	Glenroy	Area 011	Same as shown in 2015 DCP project list	\$43,606
RD0034	DI	Roads	Wentworth Avenue. Brentwood to Dead End	Road Reconstruction	Pascoe Vale	Area 007	Same as shown in 2015 DCP project list	\$391,107
RD0833	DI	Roads	Colorado Street. Watt to Quick (Part A)	Road Resurfacing	Pascoe Vale	Area 008	Same as shown in 2015 DCP project list	\$5,071



DCP No	Category	Туре	2022DCP Project Location	Description	Suburb	Charging Area	Reference Document	2022 Cost
RD0828	DI	Roads	Glen Street. Hilton to Melbourne	Road Resurfacing	Glenroy	Area 011	Same as shown in 2015 DCP project list	\$48,150
RD0810	DI	Roads	Jukes Road. Minona to Tyson	Road Resurfacing	Fawkner	Area 009	Same as shown in 2015 DCP project list	\$63,744
RD0798	DI	Roads	Seggan Circle. Gowanbrae to Dead End	Road Reconstruction	Gowanbrae/Tullamarine	Area 012	Same as shown in 2015 DCP project list	\$15,058
RD0783	DI	Roads	Albion Street. Hamilton to Pearson	Road Reconstruction	Brunswick West	Area 003	Same as shown in 2015 DCP project list	\$35,850
RD0758	DI	Roads	Peterson Avenue. Mehegan to Jackson	Road Reconstruction	Coburg North	Area 006	Same as shown in 2015 DCP project list	\$195,554
RD0710	DI	Roads	Lawrence Street. Middle to Walter	Road Resurfacing	Hadfield	Area 010	Same as shown in 2015 DCP project list	\$29,201
RD0157	DI	Roads	Derby Street to Turner Street	Alteration to roundabout and for pedestrian movements	Pascoe Vale South	Area 007	Same as shown in 2015 DCP project list	\$16,426
RD0047	DI	Roads	O'Hea Street. Anderson to Davern (Part A)	Road Resurfacing	Pascoe Vale	Area 007	Same as shown in 2015 DCP project list	\$36,310
RD0062	DI	Roads	Reynard Street. Reynolds to Lemnos	Road Resurfacing	Pascoe Vale	Area 007	Same as shown in 2015 DCP project list	\$36,489
RD0431	DI	Roads	Daphne Street. Waratah to O'Hea (Part A)	Road Reconstruction	Pascoe Vale South	Area 005	Same as shown in 2015 DCP project list	\$205,983



DCP No	Category	Туре	2022DCP Project Location	Description	Suburb	Charging Area	Reference Document	2022 Cost
RD0073	DI	Roads	Hackett Street. Bell to Greenbank	Road Resurfacing	Pascoe Vale	Area 007	Same as shown in 2015 DCP project list	\$39,111
RD0153	DI	Roads	Northgate Street. Bolingbroke to O'Hea	Traffic Control Devices (speed humps)	Pascoe Vale	Area 007	Same as shown in 2015 DCP project list	\$39,111
RD0165	DI	Roads	Mckeon Avenue. Dead End to Hillview	Road Reconstruction	Pascoe Vale	Area 007	Same as shown in 2015 DCP project list	\$429,566
RD0195	DI	Roads	Arndt Road. Watt to Quick (Part A)	Road Resurfacing	Pascoe Vale	Area 007	Same as shown in 2015 DCP project list	\$4,693
RD0287	DI	Roads	Dale Avenue. Bradley to O'Hea (Part A)	Road Reconstruction	Pascoe Vale	Area 007	Same as shown in 2015 DCP project list	\$144,710
RD0310	DI	Roads	Princes Terrace. Waverley to Springhall	Road Reconstruction	Pascoe Vale	Area 007	Same as shown in 2015 DCP project list	\$390,129
RD0335	DI	Roads	Callander Road. Snell to Watt (Part A)	Road Resurfacing	Pascoe Vale	Area 007	Same as shown in 2015 DCP project list	\$23,028
RD0347	DI	Roads	Lochinvar Street. Woodlands to Dead End	Road Resurfacing	Pascoe Vale	Area 007	Same as shown in 2015 DCP project list	\$24,625
RD0361	DI	Roads	Parkside Boulevard. Acacia to Peppercorn	Road Resurfacing	Pascoe Vale	Area 007	Same as shown in 2015 DCP project list	\$17,999
RD0370	DI	Roads	Reynard Street Mitchell-Turnbull	Road Resurfacing	Pascoe Vale	Area 007	Same as shown in 2015 DCP project list	\$39,268



DCP No	Category	Туре	2022DCP Project Location	Description	Suburb	Charging Area	Reference Document	2022 Cost
RD0371	DI	Roads	Henley Street The Boulevar-Brentwood	Road Resurfacing	Pascoe Vale	Area 007	Same as shown in 2015 DCP project list	\$23,095
RD0461	DI	Roads	Vaux Street. Gallipoli to Mitchell	Road Resurfacing	Pascoe Vale	Area 007	Same as shown in 2015 DCP project list	\$65,308
RD0477	DI	Roads	Vaux Street. Reynolds to Gallipoli	Road Resurfacing	Pascoe Vale	Area 007	Same as shown in 2015 DCP project list	\$41,796
RD0479	DI	Roads	Hillview Avenue. Reynard to Purches	Road Resurfacing	Pascoe Vale	Area 007	Same as shown in 2015 DCP project list	\$39,111
RD0559	DI	Roads	Thistle Street. Hackett to Mitchell	Road Reconstruction	Pascoe Vale	Area 007	Same as shown in 2015 DCP project list	\$391,107
RD0578	DI	Roads	Greenbank Crescent. Divided Road to Bell	Road Reconstruction	Pascoe Vale	Area 007	Same as shown in 2015 DCP project list	\$97,777
RD0601	DI	Roads	Mitchell Parade. Reynard to Le Cateau	Road Resurfacing	Pascoe Vale	Area 007	Same as shown in 2015 DCP project list	\$63,521
RD0603	DI	Roads	Royal Parade. Bell to Brearley	Road Resurfacing	Pascoe Vale	Area 007	Same as shown in 2015 DCP project list	\$24,286
RD0707	DI	Roads	Lewis Street. Plumpton to Waterloo	Road Resurfacing	Glenroy	Area 011	Same as shown in 2015 DCP project list	\$30,083
RD0705	DI	Roads	Kalang Road. Waterloo to Plumpton	Road Resurfacing	Glenroy	Area 011	Same as shown in 2015 DCP project list	\$29,083



DCP No	Category	Туре	2022DCP Project Location	Description	Suburb	Charging Area	Reference Document	2022 Cost
RD1380N	DI	Roads	West Street Neighbourhood Centre	Streetscape Upgrade	Hadfield	Area 010	Neighbourhood Centres Strategy, 2022-26 Council Budget	\$2,964,855
RD1379N	DI	Roads	Wroxham Court. Bungay to Dead End	Road Reconstruction	Fawkner	Area 009	Annual Road Reconstruction & Resurfacing Program Information Sheet, 2022-26 Council Budget	\$15,362
RD0195	DI	Roads	Arndt Road. Watt to Quick (Part A)	Road Resurfacing	Pascoe Vale	Area 008	Same as shown in 2015 DCP project list	\$18,773
RD1217	DI	Roads	Barak Court. Rhodes to Dead End	Road Resurfacing	Oak Park	Area 008	Same as shown in 2015 DCP project list	\$18,439
RD0335	DI	Roads	Callander Road. Snell to Watt (Part A)	Road Resurfacing	Pascoe Vale	Area 008	Same as shown in 2015 DCP project list	\$6,495
RD0331	DI	Roads	Charlotte Street. Barina to Waterloo	Road Resurfacing	Oak Park	Area 008	Same as shown in 2015 DCP project list	\$20,371
RD0330	DI	Roads	Curie Avenue. Hermione to Grevillia	Road Resurfacing	Oak Park	Area 008	Same as shown in 2015 DCP project list	\$25,778
RD0427	DI	Roads	Gregory Street. Winifred to Dead End	Road Reconstruction	Oak Park	Area 008	Same as shown in 2015 DCP project list	\$252,916
RD0612	DI	Roads	Ridge Road. Pines to Willett	Road Resurfacing	Oak Park	Area 008	Same as shown in 2015 DCP project list	\$13,037



DCP No	Category	Туре	2022DCP Project Location	Description	Suburb	Charging Area	Reference Document	2022 Cost
RD0595	DI	Roads	Ridge Road. Willett to Victoria	Road Resurfacing	Oak Park	Area 008	Same as shown in 2015 DCP project list	\$25,930
RD0486	DI	Roads	School Court. Barak to Dead End	Road Resurfacing	Oak Park	Area 008	Same as shown in 2015 DCP project list	\$15,427
RD0046	DI	Roads	Snell Grove. Hermione to Nerissa	Road Resurfacing	Oak Park	Area 008	Same as shown in 2015 DCP project list	\$23,245
RD0928	DI	Roads	Victoria Street. George to William (Part A)	Road Resurfacing	Oak Park	Area 008	Same as shown in 2015 DCP project list	\$12,710
RD0090	DI	Roads	Waterloo Road. Jessie to Snell	Road Resurfacing	Oak Park	Area 008	Same as shown in 2015 DCP project list	\$31,043
RD0825	DI	Roads	Watt Avenue. Devon to Harra (Part A)	Road Resurfacing	Pascoe Vale	Area 008	Same as shown in 2015 DCP project list	\$31,704
RD0832	DI	Roads	Watt Avenue. Harra to Malcolm	Road Resurfacing	Oak Park	Area 008	Same as shown in 2015 DCP project list	\$28,345
RD0715	DI	Roads	Alec Crescent. Anderson to Hogan	Road Resurfacing	Fawkner	Area 009	Same as shown in 2015 DCP project list	\$38,929
RD0930	DI	Roads	Boston Street. Denys to Lowson	Road Resurfacing	Fawkner	Area 009	Same as shown in 2015 DCP project list	\$19,236
RD0064	DI	Roads	Brockley Road. Lorne to Argyle	Road Resurfacing	Fawkner	Area 009	Same as shown in 2015 DCP project list	\$22,812



DCP No	Category	Туре	2022DCP Project Location	Description	Suburb	Charging Area	Reference Document	2022 Cost
RD0078	DI	Roads	Denys Street. Boston to William	Road Resurfacing	Fawkner	Area 009	Same as shown in 2015 DCP project list	\$39,150
RD0044	DI	Roads	Denys Street. Welch to Boston	Road Resurfacing	Fawkner	Area 009	Same as shown in 2015 DCP project list	\$20,490
RD0911	DI	Roads	Leighton Crescent. Hedley to Anderson	Road Resurfacing	Fawkner	Area 009	Same as shown in 2015 DCP project list	\$19,789
RD0711	DI	Roads	Lovely Street. Hume to Welch	Road Resurfacing	Fawkner	Area 009	Same as shown in 2015 DCP project list	\$16,745
RD0351	DI	Roads	Major Road William to Dowling	Road Resurfacing	Fawkner	Area 009	Same as shown in 2015 DCP project list	\$64,243
RD0344	DI	Roads	Marlborough Street. Albert to Princess	Road Resurfacing	Fawkner	Area 009	Same as shown in 2015 DCP project list	\$37,902
RD0560	DI	Roads	Marlborough Street. Imaroo to Derby	Road Reconstruction	Fawkner	Area 009	Same as shown in 2015 DCP project list	\$274,764
RD0082	DI	Roads	Mcbryde Street. Claremont to Somerlayton	Road Resurfacing	Fawkner	Area 009	Same as shown in 2015 DCP project list	\$15,656
RD0802	DI	Roads	McDougall Street. Jukes to Murray	Road Resurfacing	Fawkner	Area 009	Same as shown in 2015 DCP project list	\$47,539
RD0369	DI	Roads	Mutton Road. Lynch to Yuroke	Road Resurfacing	Fawkner	Area 009	Same as shown in 2015 DCP project list	\$40,749



DCP No	Category	Туре	2022DCP Project Location	Description	Suburb	Charging Area	Reference Document	2022 Cost
RD0724	DI	Roads	Patricia Drive. Lowson to Dead End	Road Resurfacing	Fawkner	Area 009	Same as shown in 2015 DCP project list	\$14,643
RD0188	DI	Roads	Victory Street. James to Dead End	Road Resurfacing	Fawkner	Area 009	Same as shown in 2015 DCP project list	\$18,338
RD0826	DI	Roads	Victory Street Mcbryde to James Fawkner	Road Resurfacing	Fawkner	Area 009	Same as shown in 2015 DCP project list	\$21,134
RD0829	DI	Roads	Yuroke Street. Mutton to Wymlet	Road Resurfacing	Fawkner	Area 009	Same as shown in 2015 DCP project list	\$20,693
RD0690	DI	Roads	O'Hea Street. Davern to Northgate (Part A)	Road Resurfacing	Pascoe Vale	Area 007	Same as shown in 2015 DCP project list	\$22,032
RD0685	DI	Roads	Tyson Street. Jukes to Denys	Road Reconstruction	Fawkner	Area 009	Same as shown in 2015 DCP project list	\$259,630
RD0676	DI	Roads	Garden Street. Belfast to Glenlyon	Road Reconstruction	Brunswick	Area 002	Same as shown in 2015 DCP project list	\$149,273
RD0614	DI	Roads	Bruce Street. Major to Lynch	Road Resurfacing	Fawkner	Area 009	Same as shown in 2015 DCP project list	\$48,471
RD0613	DI	Roads	Sharp Grove. Lorensen to Glyndon	Road Resurfacing	Coburg North	Area 006	Same as shown in 2015 DCP project list	\$14,762
RD0604	DI	Roads	Campbell Street. De Carle to Dead End	Road Resurfacing	Coburg	Area 004	Same as shown in 2015 DCP project list	\$26,074



DCP No	Category	Туре	2022DCP Project Location	Description	Suburb	Charging Area	Reference Document	2022 Cost
RD0592	DI	Roads	Daley Street. Cardinal to Glen	Road Resurfacing	Glenroy	Area 011	Same as shown in 2015 DCP project list	\$32,592
RD0572	DI	Roads	Bain Avenue. Plaisted to Boundary	Road Reconstruction	Coburg North	Area 006	Same as shown in 2015 DCP project list	\$198,161
RD0561	DI	Roads	Seacombe Street. Winn to Lock	Road Reconstruction	Fawkner	Area 009	Same as shown in 2015 DCP project list	\$156,443
RD1378N	DI	Roads	Winn Grove. Ledger to Lynch	Road Reconstruction	Fawkner	Area 009	Annual Road Reconstruction & Resurfacing Program Information Sheet, 2022-26 Council Budget	\$27,588
RD1377N	DI	Roads	Wembley Road. Argyle to Lorne	Road Reconstruction	Fawkner	Area 009	Annual Road Reconstruction & Resurfacing Program Information Sheet, 2022-26 Council Budget	\$32,462
RD1376N	DI	Roads	Vervale Avenue. Mcbryde to Tyrrell	Road Reconstruction	Fawkner	Area 009	Annual Road Reconstruction & Resurfacing Program Information Sheet, 2022-26 Council Budget	\$44,987



DCP No	Category	Туре	2022DCP Project Location	Description	Suburb	Charging Area	Reference Document	2022 Cost
RD1375N	DI	Roads	Tyrrell Crescent. Undera to Mcbryde	Road Reconstruction	Fawkner	Area 009	Annual Road Reconstruction & Resurfacing Program Information Sheet, 2022-26 Council Budget	\$38,090
RD1374N	DI	Roads	Tucker Street. Lock to Major	Road Reconstruction	Fawkner	Area 009	Annual Road Reconstruction & Resurfacing Program Information Sheet, 2022-26 Council Budget	\$35,506
RD1372N	DI	Roads	Rohan Court. Anderson to Dead End	Road Reconstruction	Fawkner	Area 009	Annual Road Reconstruction & Resurfacing Program Information Sheet, 2022-26 Council Budget	\$7,268
RD1371N	DI	Roads	Princess Street. Queens to Argyle	Road Reconstruction	Fawkner	Area 009	Annual Road Reconstruction & Resurfacing Program Information Sheet, 2022-26 Council Budget	\$31,193
RD1370N	DI	Roads	Murray Street. Hume to Mcdougall	Road Reconstruction	Fawkner	Area 009	Annual Road Reconstruction & Resurfacing Program Information Sheet, 2022-26 Council Budget	\$42,144



DCP No	Category	Туре	2022DCP Project Location	Description	Suburb	Charging Area	Reference Document	2022 Cost
RD1369N	DI	Roads	Miller Street. Major to Dead End	Road Reconstruction	Fawkner	Area 009	Annual Road Reconstruction & Resurfacing Program Information Sheet, 2022-26 Council Budget	\$32,680
RD1368N	DI	Roads	Mcbryde Street. Tyrrell to Vervale	Road Reconstruction	Fawkner	Area 009	Annual Road Reconstruction & Resurfacing Program Information Sheet, 2022-26 Council Budget	\$38,838
RD1367N	DI	Roads	Mcbryde Street. Lorne to Tyrrell	Road Reconstruction	Fawkner	Area 009	Annual Road Reconstruction & Resurfacing Program Information Sheet, 2022-26 Council Budget	\$32,459
RD1366N	DI	Roads	Mcbryde Street. Argyle to Lorne	Road Reconstruction	Fawkner	Area 009	Annual Road Reconstruction & Resurfacing Program Information Sheet, 2022-26 Council Budget	\$38,088
RD1365N	DI	Roads	Margaret Street. Mcdougall to Hume	Road Reconstruction	Fawkner	Area 009	Annual Road Reconstruction & Resurfacing Program Information Sheet, 2022-26 Council Budget	\$55,176



DCP No	Category	Туре	2022DCP Project Location	Description	Suburb	Charging Area	Reference Document	2022 Cost
RD1364N	DI	Roads	Maher Street. Mcdougall to Hume	Road Reconstruction	Fawkner	Area 009	Annual Road Reconstruction & Resurfacing Program Information Sheet, 2022-26 Council Budget	\$45,458
RD1363N	DI	Roads	Lynch Road. Mutton to Tyrrell	Road Reconstruction	Fawkner	Area 009	Annual Road Reconstruction & Resurfacing Program Information Sheet, 2022-26 Council Budget	\$61,940
RD1360N	DI	Roads	Leonard Street. Mcbryde to Dead End	Road Reconstruction	Fawkner	Area 009	Annual Road Reconstruction & Resurfacing Program Information Sheet, 2022-26 Council Budget	\$8,127
RD1359N	DI	Roads	Leo Street. Dead End to Hume	Road Reconstruction	Fawkner	Area 009	Annual Road Reconstruction & Resurfacing Program Information Sheet, 2022-26 Council Budget	\$42,793
RD1351N	DI	Roads	Hedley Street. Leighton to Eva	Road Reconstruction	Fawkner	Area 009	Annual Road Reconstruction & Resurfacing Program Information Sheet, 2022-26 Council Budget	\$28,685



DCP No	Category	Туре	2022DCP Project Location	Description	Suburb	Charging Area	Reference Document	2022 Cost
RD1342N	DI	Roads	Brian Street. Alec to Birchwood	Road Reconstruction	Fawkner	Area 009	Annual Road Reconstruction & Resurfacing Program Information Sheet, 2022-26 Council Budget	\$41,681
RD1341N	DI	Roads	Basil Street. Bonwick to McDougall	Road Reconstruction	Fawkner	Area 009	Annual Road Reconstruction & Resurfacing Program Information Sheet, 2022-26 Council Budget	\$16,459
RD1340N	DI	Roads	Baan Close. Imaroo to Dead End	Road Reconstruction	Fawkner	Area 009	Annual Road Reconstruction & Resurfacing Program Information Sheet, 2022-26 Council Budget	\$8,075
RD1336N	DI	Roads	Albert Street. Argyle to Queens	Road Reconstruction	Fawkner	Area 009	Annual Road Reconstruction & Resurfacing Program Information Sheet, 2022-26 Council Budget	\$31,184
RD1335N	DI	Roads	Grandview Avenue. Brearley to Princes	Road Reconstruction	Pascoe Vale South	Area 005	Annual Road Reconstruction & Resurfacing Program Information Sheet, 2022-26 Council Budget	\$586,500



DCP No	Category	Туре	2022DCP Project Location	Description	Suburb	Charging Area	Reference Document	2022 Cost
RD1334N	DI	Roads	Ellenvale Avenue. Winifred to Hillview	Road Reconstruction	Pascoe Vale South	Area 005	Annual Road Reconstruction & Resurfacing Program Information Sheet, 2022-26 Council Budget	\$543,750
RD1333N	DI	Roads	Ellenvale Avenue. Hillview to Dead End	Road Reconstruction	Pascoe Vale South	Area 005	Annual Road Reconstruction & Resurfacing Program Information Sheet, 2022-26 Council Budget	\$273,000
RD1332N	DI	Roads	O'Hea Street. Lonsdale to Montefiore	Road Reconstruction	Coburg	Area 004	Annual Road Reconstruction & Resurfacing Program Information Sheet, 2022-26 Council Budget	\$1,085,577
RD1331N	DI	Roads	Alva Grove. Urquhart to Bell	Road Reconstruction	Coburg	Area 004	Annual Road Reconstruction & Resurfacing Program Information Sheet, 2022-26 Council Budget	\$221,949
RD1329N	DI	Roads	Montifore Street. Murray to O'Hea	Road Reconstruction	Coburg	Area 004	Annual Road Reconstruction & Resurfacing Program Information Sheet, 2022-26 Council Budget	\$437,787



DCP No	Category	Туре	2022DCP Project Location	Description	Suburb	Charging Area	Reference Document	2022 Cost
RD1328N	DI	Roads	O'Hea Street. Clifton to Lonsdale	Road Reconstruction	Coburg	Area 004	Annual Road Reconstruction & Resurfacing Program Information Sheet, 2022-26 Council Budget	\$952,321
RD1327N	DI	Roads	Urquhart Street. Alva to Keith	Road Reconstruction	Coburg	Area 004	Annual Road Reconstruction & Resurfacing Program Information Sheet, 2022-26 Council Budget	\$234,061
RD1326N	DI	Roads	O'Hea Street. Montefiore to Bishop	Road Reconstruction	Coburg	Area 004	Annual Road Reconstruction & Resurfacing Program Information Sheet, 2022-26 Council Budget	\$609,177
RD1324N	DI	Roads	Fowler Street. Walsh to Dead End	Road Reconstruction	Coburg	Area 004	Annual Road Reconstruction & Resurfacing Program Information Sheet, 2022-26 Council Budget	\$228,387
RD0720	DI	Roads	Domain Street. Middle to Stratford	Road Resurfacing	Hadfield	Area 010	Same as shown in 2015 DCP project list	\$37,455
RD0211	DI	Roads	Sutherland Street. Edgar to Samson	Road Resurfacing	Hadfield	Area 010	Same as shown in 2015 DCP project list	\$25,930



DCP No	Category	Туре	2022DCP Project Location	Description	Suburb	Charging Area	Reference Document	2022 Cost
RD0353	DI	Roads	Sutherland Street. Katoomba to Middle	Road Resurfacing	Hadfield	Area 010	Same as shown in 2015 DCP project list	\$21,575
RD0919	DI	Roads	Walter Street. Jensen to West	Road Resurfacing	Hadfield	Area 010	Same as shown in 2015 DCP project list	\$29,392
RD0756	DI	Roads	Greenwood Street. Bell to O'Hea	Road Reconstruction	Pascoe Vale	Area 007	Same as shown in 2015 DCP project list	\$180,235
RD0472	DI	Roads	McPherson Street. Reynard to Berry	Road Resurfacing	Coburg	Area 004	Same as shown in 2015 DCP project list	\$19,555
RD0465	DI	Roads	Moonee Parade. Union to Jewell	Road Resurfacing	Brunswick West	Area 003	Same as shown in 2015 DCP project list	\$39,013
RD0454	DI	Roads	Hudson Street. Tyson to Minona	Road Resurfacing	Fawkner	Area 009	Same as shown in 2015 DCP project list	\$30,744
RD0453	DI	Roads	Phoenix Street. Dead End to Sydney	Road Resurfacing	Brunswick	Area 002	Same as shown in 2015 DCP project list	\$26,926
RD0452	DI	Roads	Holroyd Street. Gaffney to O'Hea	Road Resurfacing	Coburg	Area 004	Same as shown in 2015 DCP project list	\$45,556
RD0432	DI	Roads	Keane Street. Carr to McMahons	Road Reconstruction	Coburg North	Area 006	Same as shown in 2015 DCP project list	\$325,923
RD0426	DI	Roads	Yungera Street. Wyuna to Mutton	Road Reconstruction	Fawkner	Area 009	Same as shown in 2015 DCP project list	\$235,968



DCP No	Category	Туре	2022DCP Project Location	Description	Suburb	Charging Area	Reference Document	2022 Cost
RD1323N	DI	Roads	Mayfield Street. Victoria to Bell	Road Reconstruction	Coburg	Area 004	Annual Road Reconstruction & Resurfacing Program Information Sheet, 2022-26 Council Budget	\$46,000
RD1322N	DI	Roads	Mayfield Street. Munro to Victoria	Road Reconstruction	Coburg	Area 004	Annual Road Reconstruction & Resurfacing Program Information Sheet, 2022-26 Council Budget	\$49,000
RD1320N	DI	Roads	Strathearn Avenue. Craigrossie to Moreland	Road Reconstruction	Coburg	Area 004	Annual Road Reconstruction & Resurfacing Program Information Sheet, 2022-26 Council Budget	\$81,600
RD0858	DI	Roads	Andrew Street. May to Ward	Road Reconstruction	Glenroy	Area 011	Same as shown in 2015 DCP project list	\$516,522
RD0616	DI	Roads	Apsley Street. Cardinal to Murray	Road Resurfacing	Glenroy	Area 011	Same as shown in 2015 DCP project list	\$26,032
RD0055	DI	Roads	Becket Street. Augustine to Gervase	Road Resurfacing	Glenroy	Area 011	Same as shown in 2015 DCP project list	\$16,219
RD0657	DI	Roads	Becket Street. Gervase to Muntz	Road Reconstruction	Glenroy	Area 011	Same as shown in 2015 DCP project list	\$36,267



DCP No	Category	Туре	2022DCP Project Location	Description	Suburb	Charging Area	Reference Document	2022 Cost
RD0068	DI	Roads	Belair Avenue. Chapman to Augustine	Road Resurfacing	Glenroy	Area 011	Same as shown in 2015 DCP project list	\$127,891
RD0879	DI	Roads	Blenheim Street Glenroy to Murrell	Road Reconstruction	Glenroy	Area 011	Same as shown in 2015 DCP project list	\$325,923
RD0200	DI	Roads	Chapman Avenue. Belair to Clovelly	Road Resurfacing	Glenroy	Area 011	Same as shown in 2015 DCP project list	\$63,443
RD0067	DI	Roads	Gladstone Parade. Chapman to Pascoe Vale	Road Resurfacing	Glenroy	Area 011	Same as shown in 2015 DCP project list	\$48,827
RD0552	DI	Roads	Glen Street. Bindi to View	Road Reconstruction	Glenroy	Area 011	Same as shown in 2015 DCP project list	\$104,295
RD0224	DI	Roads	Hartington Street. Corrigan to Melbourne	Road Resurfacing	Glenroy	Area 011	Same as shown in 2015 DCP project list	\$43,606
RD0352	DI	Roads	Hartington Street. Melbourne to Marlborough	Road Resurfacing	Glenroy	Area 011	Same as shown in 2015 DCP project list	\$43,655
RD1194	DI	Roads	Isla Avenue. Hilda to Hilton	Road Reconstruction	Glenroy	Area 011	Same as shown in 2015 DCP project list	\$417,181
RD0704	DI	Roads	Karin Crescent. Dead End to Augustine	Road Resurfacing	Glenroy	Area 011	Same as shown in 2015 DCP project list	\$23,964
RD0017	DI	Roads	Loongana Avenue. Palana to Pengana	Road Reconstruction	Glenroy	Area 011	Same as shown in 2015 DCP project list	\$134,966



DCP No	Category	Туре	2022DCP Project Location	Description	Suburb	Charging Area	Reference Document	2022 Cost
RD0016	DI	Roads	Loongana Avenue. William to Palana	Road Reconstruction	Glenroy	Area 011	Same as shown in 2015 DCP project list	\$210,198
RD0201	DI	Roads	Lytton Street. Chapman to William	Road Resurfacing	Glenroy	Area 011	Same as shown in 2015 DCP project list	\$65,185
RD0781	DI	Roads	Lytton Street. Pascoe Vale to Chapman	Road Reconstruction	Glenroy	Area 011	Same as shown in 2015 DCP project list	\$53,742
RD0845	DI	Roads	Maude Avenue. Melbourne to Glenroy	Road Resurfacing	Glenroy	Area 011	Same as shown in 2015 DCP project list	\$30,366
RD0805	DI	Roads	May Street. Hilton to Evell	Road Resurfacing	Glenroy	Area 011	Same as shown in 2015 DCP project list	\$29,994
RD0316	DI	Roads	Melbourne Avenue. Widford to Beatty	Road Resurfacing	Glenroy	Area 011	Same as shown in 2015 DCP project list	\$32,592
RD0362	DI	Roads	Milton Street. Mackinnon to Patrick	Road Resurfacing	Glenroy	Area 011	Same as shown in 2015 DCP project list	\$19,134
RD0086	DI	Roads	Palana Street. Menana to Pengana	Road Resurfacing	Glenroy	Area 011	Same as shown in 2015 DCP project list	\$24,878
RD0348	DI	Roads	Patrick Street. Plumpton to Waterloo	Road Resurfacing	Glenroy	Area 011	Same as shown in 2015 DCP project list	\$31,438
RD0360	DI	Roads	Pengana Avenue. William to Palana	Road Resurfacing	Glenroy	Area 011	Same as shown in 2015 DCP project list	\$26,405



DCP No	Category	Туре	2022DCP Project Location	Description	Suburb	Charging Area	Reference Document	2022 Cost
RD0225	DI	Roads	Reserve Crescent. Dead End to Augustine	Road Resurfacing	Glenroy	Area 011	Same as shown in 2015 DCP project list	\$16,338
RD0669	DI	Roads	Sadie Street. Morell to Bourchier	Road Reconstruction	Glenroy	Area 011	Same as shown in 2015 DCP project list	\$28,801
RD0302	DI	Roads	Tudor Street. Waterloo to Plumpton	Road Reconstruction	Glenroy	Area 011	Same as shown in 2015 DCP project list	\$325,923
RD0928	DI	Roads	Victoria Street. George to William (Part A)	Road Resurfacing	Oak Park	Area 011	Same as shown in 2015 DCP project list	\$36,176
RD0342	DI	Roads	Widford Street. Daley Street Intersection	Road Resurfacing	Glenroy	Area 011	Same as shown in 2015 DCP project list	\$26,243
RD0373	DI	Roads	Canberra Street. Fifth to Fourth	Road Resurfacing	Brunswick	Area 002	Same as shown in 2015 DCP project list	\$18,417
RD0366	DI	Roads	Denys Street. William to Minona	Road Resurfacing	Fawkner	Area 009	Same as shown in 2015 DCP project list	\$24,897
RD0358	DI	Roads	Ferriman Street. Dawson to Collier	Road Resurfacing	Brunswick West	Area 003	Same as shown in 2015 DCP project list	\$19,694
RD0354	DI	Roads	Glen Street. Delhi to Hilton	Road Resurfacing	Glenroy	Area 011	Same as shown in 2015 DCP project list	\$21,015
RD0343	DI	Roads	Chapman Avenue. George to Pascoe Vale	Road Resurfacing	Glenroy	Area 011	Same as shown in 2015 DCP project list	\$22,144



DCP No	Category	Туре	2022DCP Project Location	Description	Suburb	Charging Area	Reference Document	2022 Cost
RD0337	DI	Roads	Audrey Avenue. Lily to Bakers	Road Resurfacing	Coburg North	Area 006	Same as shown in 2015 DCP project list	\$39,111
RD0320	DI	Roads	Lanigan Street. Denys to Lowson	Road Resurfacing	Fawkner	Area 009	Same as shown in 2015 DCP project list	\$20,812
RD0825	DI	Roads	Watt Avenue. Devon to Harra (Part A)	Road Resurfacing	Pascoe Vale	Area 007	Same as shown in 2015 DCP project list	\$7,436
RD0233	DI	Roads	Glenfern Place. West to Dead End (Part A)	Road Resurfacing	Hadfield	Area 010	Same as shown in 2015 DCP project list	\$4,479
RD0233	DI	Roads	Glenfern Place. West to Dead End (Part A)	Road Resurfacing	Hadfield	Area 011	Same as shown in 2015 DCP project list	\$12,113
RD0217	DI	Roads	De Carle Street The Avenue- The Grove	Road Reconstruction	Coburg	Area 004	Annual Road Reconstruction & Resurfacing Program Information Sheet, 2022-26 Council Budget	\$45,629
RD0208	DI	Roads	Electric Avenue. Plumpton to Waterloo	Road Resurfacing	Glenroy	Area 011	Same as shown in 2015 DCP project list	\$28,540
RD1319N	DI	Roads	Connolly Avenue. Goff to Meadow	Road Reconstruction	Coburg	Area 004	Annual Road Reconstruction & Resurfacing Program Information Sheet, 2022-26 Council Budget	\$27,400



DCP No	Category	Туре	2022DCP Project Location	Description	Suburb	Charging Area	Reference Document	2022 Cost
RD1318N	DI	Roads	Barrow Street. Harding to Bell	Road Reconstruction	Coburg	Area 004	Annual Road Reconstruction & Resurfacing Program Information Sheet, 2022-26 Council Budget	\$129,300
RD1317N	DI	Roads	Fraser Street. O'Hea to Murray	Road Reconstruction	Coburg	Area 004	Annual Road Reconstruction & Resurfacing Program Information Sheet, 2022-26 Council Budget	\$41,100
RD1316N	DI	Roads	Meadow Street. Elizabeth to Connolly	Road Reconstruction	Coburg	Area 004	Annual Road Reconstruction & Resurfacing Program Information Sheet, 2022-26 Council Budget	\$53,900
RD1315N	DI	Roads	Alice Street. Victoria to Bell	Road Reconstruction	Coburg	Area 004	Annual Road Reconstruction & Resurfacing Program Information Sheet, 2022-26 Council Budget	\$45,200
RD1314N	DI	Roads	Grafton Street. Shaftesbury to Dead End	Road Reconstruction	Coburg	Area 004	Annual Road Reconstruction & Resurfacing Program Information Sheet, 2022-26 Council Budget	\$13,100



DCP No	Category	Туре	2022DCP Project Location	Description	Suburb	Charging Area	Reference Document	2022 Cost
RD1313N	DI	Roads	Huntington Grove. Rennie to Carlisle	Road Reconstruction	Coburg	Area 004	Annual Road Reconstruction & Resurfacing Program Information Sheet, 2022-26 Council Budget	\$72,400
RD1312N	DI	Roads	Rogers Street. Sydney to Ross	Road Reconstruction	Coburg	Area 004	Annual Road Reconstruction & Resurfacing Program Information Sheet, 2022-26 Council Budget	\$16,900
RD1311N	DI	Roads	Mckay Street. Wilson to Bell	Road Reconstruction	Coburg	Area 004	Annual Road Reconstruction & Resurfacing Program Information Sheet, 2022-26 Council Budget	\$46,600
RD1309N	DI	Roads	Darlington Grove. The Grove to Rennie	Road Reconstruction	Coburg	Area 004	Annual Road Reconstruction & Resurfacing Program Information Sheet, 2022-26 Council Budget	\$26,600
RD1308N	DI	Roads	Portland Street. Reynard to Munro	Road Reconstruction	Coburg	Area 004	Annual Road Reconstruction & Resurfacing Program Information Sheet, 2022-26 Council Budget	\$71,900



DCP No	Category	Туре	2022DCP Project Location	Description	Suburb	Charging Area	Reference Document	2022 Cost
RD1307N	DI	Roads	Connolly Avenue. Meadow to Goff	Road Reconstruction	Coburg	Area 004	Annual Road Reconstruction & Resurfacing Program Information Sheet, 2022-26 Council Budget	\$41,200
RD1306N	DI	Roads	Mavis Street. Willow to Dead End	Road Reconstruction	Coburg	Area 004	Annual Road Reconstruction & Resurfacing Program Information Sheet, 2022-26 Council Budget	\$9,500
RD1305N	DI	Roads	Liverpool Street. Reynard to Munro	Road Reconstruction	Coburg	Area 004	Annual Road Reconstruction & Resurfacing Program Information Sheet, 2022-26 Council Budget	\$71,400
RD1304N	DI	Roads	Barrow Street. Walsh to Sheffield	Road Reconstruction	Coburg	Area 004	Annual Road Reconstruction & Resurfacing Program Information Sheet, 2022-26 Council Budget	\$32,700
RD0341	DI	Roads	Bluebell Crescent. Clover to Elms	Road Resurfacing	Gowanbrae/Tullamarine	Area 012	Same as shown in 2015 DCP project list	\$119,522
RD0091	DI	Roads	Coventry Street. Malvern to Change Of Width	Road Resurfacing	Gowanbrae/Tullamarine	Area 012	Same as shown in 2015 DCP project list	\$39,111



DCP No	Category	Туре	2022DCP Project Location	Description	Suburb	Charging Area	Reference Document	2022 Cost
RD0037	DI	Roads	Coventry Street. Malvern to Change of Width	Road Resurfacing	Gowanbrae/Tullamarine	Area 012	Same as shown in 2015 DCP project list	\$35,270
RD0326	DI	Roads	Primula Boulevard. Dead End to South to Lanark	Road Resurfacing	Gowanbrae/Tullamarine	Area 012	Same as shown in 2015 DCP project list	\$28,731
RD0822	DI	Roads	Rose Court. Rutherglen to Dead End	Road Resurfacing	Gowanbrae/Tullamarine	Area 012	Same as shown in 2015 DCP project list	\$69,751
RD0203	DI	Roads	Middle Street. Lawrence to David	Road Resurfacing	Hadfield	Area 010	Same as shown in 2015 DCP project list	\$79,537
DR100N	DI	Drainage	White Street to Fitzroy North	Drainage Upgrades (location 37 in reference document)	Brunswick East/North Fitzroy	Area 001	Drainage Improvement Plan, 2022-26 Council Budget	\$380,000
DR101N	DI	Drainage	Charles Street and Dods Street	Drainage Renewal	Brunswick	Area 002	Drainage Asset Management Plan, 2022-26 Council Budget	\$76,000
DR102N	DI	Drainage	Union Street. Millward to Brunswick	Drainage Renewal (location 24 in reference document)	Brunswick	Area 002	Drainage Improvement Plan, 2022-26 Council Budget	\$1,282,500
DR103N	DI	Drainage	Patterson Street. Tinning to Albion	Drainage Renewal	Brunswick	Area 002	Drainage Asset Management Plan, 2022-26 Council Budget	\$131,100
DR104N	DI	Drainage	Katawa Grove. Cooraminta to Dead End	Drainage Renewal	Brunswick	Area 002	Drainage Asset Management Plan, 2022-26 Council Budget	\$128,250



DCP No	Category	Туре	2022DCP Project Location	Description	Suburb	Charging Area	Reference Document	2022 Cost
DR105N	DI	Drainage	Peveril Street. Sydney to Cameron	Drainage Renewal	Brunswick	Area 002	Drainage Asset Management Plan, 2022-26 Council Budget	\$136,800
DR106N	DI	Drainage	Carnarvon Street. Dorothy to Stewart	Drainage Renewal	Brunswick	Area 002	Drainage Asset Management Plan, 2022-26 Council Budget	\$82,650
DR107N	DI	Drainage	Carnarvon Street. Blyth to Dorothy	Drainage Renewal	Brunswick	Area 002	Drainage Asset Management Plan, 2022-26 Council Budget	\$125,400
DR108N	DI	Drainage	Newman Street. Pearson to Westboume	Drainage Renewal	Brunswick	Area 002	Drainage Asset Management Plan, 2022-26 Council Budget	\$142,016
DR109N	DI	Drainage	Tinning Street. Walter to Patterson	Drainage Renewal	Brunswick	Area 002	Drainage Asset Management Plan, 2022-26 Council Budget	\$219,126
DR110N	DI	Drainage	Tinning Street. Patterson to Garnet	Drainage Renewal	Brunswick	Area 002	Drainage Asset Management Plan, 2022-26 Council Budget	\$90,844
DR111N	DI	Drainage	Shamrock Street	Drainage Renewal	Brunswick West	Area 003	Drainage Asset Management Plan, 2022-26 Council Budget	\$114,000
DR128N	DI	Drainage	De Carle Street. Donald to Davies	Drainage Renewal	Brunswick	Area 002	Drainage Asset Management Plan, 2022-26 Council Budget	\$213,273



DCP No	Category	Туре	2022DCP Project Location	Description	Suburb	Charging Area	Reference Document	2022 Cost
DR131N	DI	Drainage	Fallon Street. Union to Collier (Left Carriageway)	Drainage Renewal (stage 2)	Brunswick	Area 002	Drainage Asset Management Plan, 2022-26 Council Budget	\$114,000
DR132N	DI	Drainage	Fallon Street. Union to Collier (Right Carriageway)	Drainage Renewal (stage 3)	Brunswick	Area 002	Drainage Asset Management Plan, 2022-26 Council Budget	\$58,995
DR130N	DI	Drainage	Fallon Street. Union to Collier	Drainage Renewal (stage 1)	Brunswick	Area 002	Drainage Asset Management Plan, 2022-26 Council Budget	\$59,240
DR98	DI	Drainage	Merribell Avenue. Nicholson to Edna	Drainage Renewal	Coburg	Area 004	Same as shown in 2015 DCP project list	\$114,725
DR04	DI	Drainage	27 Devon Avenue to Moreland	Drainage Renewal	Coburg	Area 004	Same as shown in 2015 DCP project list	\$182,517
DR112N	DI	Drainage	Blair Street	Drainage Renewal	Coburg	Area 004	Drainage Asset Management Plan, 2022-26 Council Budget	\$285,000
DR142N	DI	Drainage	Carlisie Street	Drainage Renewal	Coburg	Area 004	Drainage Asset Management Plan, 2022-26 Council Budget	\$247,000
DR129N	DI	Drainage	Shore Grove. McMahons to Carr	Drainage Renewal	Coburg North	Area 006	Drainage Asset Management Plan, 2022-26 Council Budget	\$209,655
DR134N	DI	Drainage	Keane Street. Carr to McMahons	Drainage Renewal	Coburg North	Area 006	Drainage Asset Management Plan, 2022-26 Council Budget	\$128,681



DCP No	Category	Туре	2022DCP Project Location	Description	Suburb	Charging Area	Reference Document	2022 Cost
DR137N	DI	Drainage	Peterson Avenue. Jackson to Outlook	Drainage Renewal	Coburg North	Area 006	Drainage Asset Management Plan, 2022-26 Council Budget	\$163,048
DR140N	DI	Drainage	Peterson Avenue. Claremont to Mehegan	Drainage Renewal	Coburg North	Area 006	Drainage Asset Management Plan, 2022-26 Council Budget	\$107,526
DR133N	DI	Drainage	Williams Road. Mantell to Gaffney	Drainage Renewal	Coburg North	Area 006	Drainage Asset Management Plan, 2022-26 Council Budget	\$125,229
DR135N	DI	Drainage	Suvla Grove. Sydney to Dead End	Drainage Renewal	Coburg North	Area 006	Drainage Asset Management Plan, 2022-26 Council Budget	\$188,499
DR138N	DI	Drainage	Mehegan Avenue. Murray to Peterson	Drainage Renewal	Coburg North	Area 006	Drainage Asset Management Plan, 2022-26 Council Budget	\$125,771
DR15	DI	Drainage	Springhall Parade. Princes to Brearley	Drainage Renewal	Pascoe Vale	Area 007	Same as shown in 2015 DCP project list	\$52,148
DR99	DI	Drainage	Callander Road. Snell to Watt (Part A)	Drainage Renewal	Pascoe Vale	Area 007	Same as shown in 2015 DCP project list	\$45,890
DR23	DI	Drainage	Prendergast Street. Walhalla to Louisville	Drainage Renewal	Pascoe Vale	Area 007	Same as shown in 2015 DCP project list	\$91,258
DR01	DI	Drainage	Springhall Parade. Brearley to Bell	Drainage Renewal	Pascoe Vale	Area 007	Same as shown in 2015 DCP project list	\$260,738



DCP No	Category	Туре	2022DCP Project Location	Description	Suburb	Charging Area	Reference Document	2022 Cost
DR113N	DI	Drainage	Moama Crescent and Jhonson Street	Drainage Upgrades (location 21 in reference document)	Pascoe Vale	Area 007	Drainage Improvement Plan, 2022-26 Council Budget	\$351,500
DR114N	DI	Drainage	Stennis Street. Lyking to Gaffney	Drainage Renewal	Pascoe Vale	Area 007	Drainage Asset Management Plan, 2022-26 Council Budget	\$182,400
DR115N	DI	Drainage	Northumberland Road. Fawkner to Longview	Drainage Renewal	Pascoe Vale	Area 007	Drainage Asset Management Plan, 2022-26 Council Budget	\$245,100
DR116N	DI	Drainage	Herbert Street. Pascoe Vale to Dead End	Drainage Renewal	Pascoe Vale	Area 007	Drainage Asset Management Plan, 2022-26 Council Budget	\$42,750
DR117N	DI	Drainage	Bendigo Street. Alpine to Cumberland	Drainage Renewal	Pascoe Vale	Area 007	Drainage Asset Management Plan, 2022-26 Council Budget	\$151,050
DR118N	DI	Drainage	Shedden Street. Derby to Sussex	Drainage Renewal	Pascoe Vale	Area 007	Drainage Asset Management Plan, 2022-26 Council Budget	\$199,500
DR119N	DI	Drainage	Daley Street. Cumberland to Alpine	Drainage Renewal	Pascoe Vale	Area 007	Drainage Asset Management Plan, 2022-26 Council Budget	\$156,750
DR120N	DI	Drainage	Northumberland Road. CRight of Wayley to Rhodes	Drainage Renewal	Pascoe Vale	Area 007	Drainage Asset Management Plan, 2022-26 Council Budget	\$111,150



DCP No	Category	Туре	2022DCP Project Location	Description	Suburb	Charging Area	Reference Document	2022 Cost
DR121N	DI	Drainage	Devon Street. View to Oak	Drainage Renewal	Pascoe Vale	Area 007	Drainage Asset Management Plan, 2022-26 Council Budget	\$228,000
DR122N	DI	Drainage	Daphne Street. Waratah to O'Hea	Drainage Renewal	Pascoe Vale	Area 007	Drainage Asset Management Plan, 2022-26 Council Budget	\$122,550
DR123N	DI	Drainage	Kent Road. Bawden to Derby	Drainage Renewal	Pascoe Vale	Area 007	Drainage Asset Management Plan, 2022-26 Council Budget	\$160,794
DR124N	DI	Drainage	Northumberland Road. Arndt to CRight of Wayley	Drainage Renewal	Pascoe Vale	Area 007	Drainage Asset Management Plan, 2022-26 Council Budget	\$333,504
DR136N	DI	Drainage	Hillview Avenue. Reynard to Purches	Drainage Renewal	Pascoe Vale	Area 007	Drainage Asset Management Plan, 2022-26 Council Budget	\$17,558
DR127N	DI	Drainage	O'Hea Street. Anderson to Davern	Drainage Renewal	Pascoe Vale	Area 007	Drainage Asset Management Plan, 2022-26 Council Budget	\$6,314
DR141N	DI	Drainage	South Street. Sussex to East Glenroy (Part B)	Drainage Renewal	Pascoe Vale	Area 007	Drainage Asset Management Plan, 2022-26 Council Budget	\$115,106
DR139N	DI	Drainage	O'Hea Street. Davern to Northgate	Drainage Renewal	Pascoe Vale	Area 007	Drainage Asset Management Plan, 2022-26 Council Budget	\$15,602



DCP No	Category	Туре	2022DCP Project Location	Description	Suburb	Charging Area	Reference Document	2022 Cost
DR99	DI	Drainage	Callander Road. Snell to Watt (Part A)	Drainage Renewal	Pascoe Vale	Area 008	Same as shown in 2015 DCP project list	\$162,701
DR143N	DI	Drainage	Sim Crescent and Victoria Street	Drainage Upgrades (location 8 in reference document)	Oak Park	Area 008	Drainage Improvement Plan, 2022-26 Council Budget	\$361,950
DR125N	DI	Drainage	718 Pascoe Vale Road (7 & 12 Clyde Court)	Drainage Renewal	Oak Park	Area 008	Drainage Asset Management Plan, 2022-26 Council Budget	\$250,800
DR97	DI	Drainage	Halsbury Street to Walter Street	Drainage Renewal	Hadfield	Area 010	Same as shown in 2015 DCP project list	\$65,185
DR126N	DI	Drainage	South Street. Everitt to West	Drainage Upgrades (location 12 in reference document)	Hadfield	Area 010	Drainage Improvement Plan, 2022-26 Council Budget	\$1,039,300
CF087	CI	Community Facility	ATC Cook Reserve. 133 to 165 Daley Street	Pavilion Upgrade	Glenroy	Area 011 Area 012	Same as shown in 2015 DCP project list	\$321,959
CF091	CI	Community Facility	ATC Cook Reserve. 133 to 165 Daley Street	Tennis Facility Upgrade	Glenroy	Area 011 Area 012	Same as shown in 2015 DCP project list	\$284,726
CF085	CI	Community Facility	Bob Hawke Centre. 24 to 26 Hudson St	Meals on Wheels Facility Upgrade	Coburg	Area 001 Area 002 Area 003 Area 004 Area 005 Area 006 Area 007 Area 008 Area 009 Area 010 Area 011 Area 012	Same as shown in 2015 DCP project list	\$699,495



DCP No	Category	Туре	2022DCP Project Location	Description	Suburb	Charging Area	Reference Document	2022 Cost
CF155N	CI	Community Facility	Bonwick Street, near 115 Jukes Road	Public Toilet Upgrade	Fawkner	Area 009	Public Toilet Strategy, 2022-26 Council Budget	\$190,000
CF100	CI	Community Facility	Brearley Reserve. 1 to 25 Heliopolis Street	Community Facility Upgrade	Pascoe Vale South	Area 004 Area 005 Area 007	Same as shown in 2015 DCP project list	\$137,024
CF124N	CI	Community Facility	Brearley Reserve. 1 to 25 Heliopolis Street	Public Toilet Upgrade	Pascoe Vale	Area 007	Public Toilet Strategy, 2022-26 Council Budget	\$47,500
CF138N	CI	Community Facility	Brunswick Baths. 14 Dawson Street	Building Systems Upgrade	Brunswick	Area 002	Aquatic and Leisure Strategy, 2022-26 Council Budget	\$114,000
CF139N	CI	Community Facility	Brunswick Baths. 14 Dawson Street	Building Renewal	Brunswick	Area 002	Aquatic and Leisure Strategy, 2022-26 Council Budget	\$997,500
CF077	CI	Community Facility	Roberts Reserve. 50 to 2 Harrison Street	Brunswick Cycling Club Pavilion Upgrade	Brunswick East/North Fitzroy	Area 001 Area 002 Area 004	Same as shown in 2015 DCP project list	\$91,715
CF029	CI	Community Facility	Roberts Reserve. 50 to 72 Harrison Street	Pavilion Upgrade (Brunswick Cycling Club)	Brunswick East/North Fitzroy	Area 001 Area 002 Area 004	Same as shown in 2015 DCP project list	\$162,388
CF058	CI	Community Facility	Bush Reserve. 227a Bell Street	Bowls Facility Upgrade	Coburg	Area 004 Area 005	Same as shown in 2015 DCP project list	\$533,314
CF052	CI	Community Facility	Bush Reserve. 227a Bell Street	Tennis Courts Upgrade	Coburg	Area 004 Area 005	Same as shown in 2015 DCP project list	\$354,812
CF008	CI	Community Facility	Campbell Reserve. 11 to 49 Moreland Road	Public Toilet Upgrade (male toilet)	Coburg	Area 001 Area 002 Area 004	Same as shown in 2015 DCP project list	\$159,572



DCP No	Category	Туре	2022DCP Project Location	Description	Suburb	Charging Area	Reference Document	2022 Cost
CF012	CI	Community Facility	CB Smith Reserve. 79 Jukes Road	Soccer Pavilion Grandstand Upgrade (stage 4 of 4)	Fawkner	Area 009	Same as shown in 2015 DCP project list	\$1,290,653
CF140N	CI	Community Facility	CERES. 7 Lee Street	Community Facility Upgrade	Brunswick East/North Fitzroy	Area 001	CERES Environmental Park Funding Agreement, 2022-26 Council Budget	\$503,025
CF069	CI	Community Facility	Charles Mutton Reserve. 86 Lorne Street	Athletics Facility Upgrade	Fawkner	Area 009	Same as shown in 2015 DCP project list	\$208,206
CF010	CI	Community Facility	Charles Mutton Reserve. 86 Lorne Street	Pavilion Upgrade	Fawkner	Area 006 Area 009	Same as shown in 2015 DCP project list	\$682,417
CF022	CI	Community Facility	Charles Mutton Reserve. 86 Lorne Street	Public Toilet Upgrade	Fawkner	Area 006 Area 009	Same as shown in 2015 DCP project list	\$56,319
CF108	CI	Community Facility	Charles Mutton Reserve. 86 Lorne Street	Tennis Facility Upgrade	Fawkner	Area 006 Area 009	Same as shown in 2015 DCP project list	\$119,640
CF141N	CI	Community Facility	Clifton Park. 377 Albert Street	Synthetic Soccer Upgrade	Brunswick	Area 002	Sport and Active Recreation Strategy, 2022-26 Council Budget	\$617,500
CF105	CI	Community Facility	Clifton Park (Festival Site). 377 Albert Street	Public Toilet Upgrade	Brunswick	Area 001 Area 002 Area 003 Area 004 Area 005 Area 006 Area 007 Area 008 Area 009 Area 010 Area 011 Area 012	Same as shown in 2015 DCP project list	\$115,739



DCP No	Category	Туре	2022DCP Project Location	Description	Suburb	Charging Area	Reference Document	2022 Cost
CF064	CI	Community Facility	Clifton Park. 377 Albert Street	Pavilion Upgrade	Brunswick	Area 002	Same as shown in 2015 DCP project list	\$225,043
CF123	DI	Community Facility	Coburg Children's Centre. 86 Bell Street	Childcare Facility Upgrade	Coburg	Area 004 Area 005	Same as shown in 2015 DCP project list	\$488,884
CF142N	CI	Community Facility	Coburg Pool. 50 Murray Road	Sand Filter Renewal	Coburg	Area 004 Area 005	Aquatic and Leisure Strategy, 2022-26 Council Budget	\$380,000
CF143N	CI	Community Facility	Coburg Senior Citizens. 21 Harding Street	Community Facility Upgrade	Coburg	Area 004	2022-26 Council Budget	\$190,000
CF039	CI	Community Facility	Cole Reserve. Cumberland Road	Community Facility Upgrade (north oval, football facility)	Pascoe Vale	Area 007	Same as shown in 2015 DCP project list	\$685,741
CF089	CI	Community Facility	Cole Reserve (South). 177b Cumberland Road	Soccer Facility Upgrade	Pascoe Vale	Area 005 Area 007	Same as shown in 2015 DCP project list	\$101,844
CF144N	DI	Community Facility	Derby Street Kindergarten Children's Centre. 122 Derby Street	Childcare Facility Upgrade	Pascoe Vale	Area 007	Early Years Infrastructure Plan, 2022-26 Council Budget	\$1,045,000
CF125N	CI	Community Facility	Pascoe Vale Pool. 7 Prospect Street	12x12m Diving Pool Upgrade	Pascoe Vale	Area 007	Aquatic and Leisure Strategy, 2022-26 Council Budget	\$23,750
CF145N	DI	Community Facility	Doris Blackburn Kindergarten. Shore Reserve. Reynard Street	Childcare Facility Upgrade	Pascoe Vale South	Area 005	Early Years Infrastructure Plan, 2022-26 Council Budget	\$522,500



DCP No	Category	Туре	2022DCP Project Location	Description	Suburb	Charging Area	Reference Document	2022 Cost
CF106	CI	Community Facility	Dunstan Reserve. 22 Peacock Street	Pavilion Upgrade	Brunswick West	Area 002 Area 003	Same as shown in 2015 DCP project list	\$877,175
CF115	DI	Community Facility	Dunstan Reserve Childcare. 49 to 55 Everett Street	Childcare Facility Upgrade	Brunswick West	Area 003 Area 005	Same as shown in 2015 DCP project list	\$2,078,212
CF126N	CI	Community Facility	Fawkner Leisure Centre. 79 to 83 Jukes Road	Outdoor Pool Rehabilitation	Fawkner	Area 009	Aquatic and Leisure Strategy, 2022-26 Council Budget	\$380,000
CF127N	CI	Community Facility	Fawkner Leisure Centre. 79 to 83 Jukes Road	Facility Redevelopment	Fawkner	Area 009 Area 010 Area 011 Area 012	Aquatic and Leisure Strategy, 2022-26 Council Budget	\$26,220,000
CF128N	CI	Community Facility	Fawkner Leisure Centre. 79 to 83 Jukes Road	Pool Blankets Rehabilitation	Fawkner	Area 009	Aquatic and Leisure Strategy, 2022-26 Council Budget	\$47,500
CF050	CI	Community Facility	CB Smith Reserve. 79 Jukes Road	Fawkner Library Upgrade	Fawkner	Area 009	Same as shown in 2015 DCP project list	\$602,305
CF129N	CI	Community Facility	Fawkner Reserve. Francis Street	Community Hal Upgrade	Fawkner	Area 009	2022-26 Council Budget	\$142,500
CF146N	CI	Community Facility	Hosken Reserve. Pallett Street	Football Pitch Upgrade	Coburg North	Area 006 Area 007	Sport and Active Recreation Strategy, 2022-26 Council Budget	\$2,764,500
CF063	CI	Community Facility	Gavin Park. Northumberland Cresent	Public Toilet Upgrade	Pascoe Vale	Area 007	Same as shown in 2015 DCP project list	\$15,058



DCP No	Category	Туре	2022DCP Project Location	Description	Suburb	Charging Area	Reference Document	2022 Cost
CF147N	CI	Community Facility	Hadfield Sporting Club. Martin Reserve. Box Forest Road	Scoreboard Upgrade	Hadfield	Area 010	Sport and Active Recreation Strategy, 2022-26 Council Budget	\$80,750
CF045	CI	Community Facility	Middle Street Reserve 90 Middle St, Hadfield	Hadfield Tennis Club Upgrade	Hadfield	Area 005 Area 007 Area 010	Same as shown in 2015 DCP project list	\$156,599
CF093	CI	Community Facility	Hallam Reserve. 144 Landells Road	Community Facility Upgrade	Pascoe Vale	Area 007 Area 010	Same as shown in 2015 DCP project list	\$262,824
CF075	CI	Community Facility	Hallam Reserve. 144 Landells Road, Pascoe Vale	Public Toilet Upgrade	Pascoe Vale	Area 007	Same as shown in 2015 DCP project list	\$166,872
CF148N	CI	Community Facility	Harold Stevens Athletics Track. Jacksons Reserve. Outlook Road	Fencing Upgrade	Coburg North	Area 006	Sport and Active Recreation Strategy, 2022-26 Council Budget	\$142,500
CF130N	CI	Community Facility	Holbrook Reserve. Jewell Crescent	Upgrade for Female Friendly Change Rooms	Brunswick West	Area 003	Sport and Active Recreation Strategy, 2022-26 Council Budget	\$1,187,500
CF066	CI	Community Facility	Hosken Reserve. 39a Shorts Road	Soccer - Footpath Facility Upgrade	Coburg North	Area 004 Area 005 Area 006 Area 007	Same as shown in 2015 DCP project list	\$274,329
CF067	CI	Community Facility	Hosken Reserve. 39a Shorts Road	Tennis Facility Upgrade	Coburg North	Area 004 Area 005 Area 006 Area 007	Same as shown in 2015 DCP project list	\$700,994
CF068	CI	Community Facility	Jackson Reserve. 1 Outlook Road	Football - Cricket Facility Upgrade	Coburg North	Area 004 Area 006	Same as shown in 2015 DCP project list	\$150,029



DCP No	Category	Туре	2022DCP Project Location	Description	Suburb	Charging Area	Reference Document	2022 Cost
CF065	CI	Community Facility	James Martin Reserve. 80-82 Domain Street	Change Rooms Upgrade	Hadfield	Area 010	Same as shown in 2015 DCP project list	\$278,155
CF102	CI	Community Facility	James Martin Reserve. 80 to 82 Domain Street	Former Pigeon Club Facility Upgrade	Hadfield	Area 010 Area 011	Same as shown in 2015 DCP project list	\$98,559
CF107	CI	Community Facility	James Martin Reserve. 80-82 Domain St Hadfield	Social Pavilion Upgrade	Hadfield	Area 010 Area 011	Same as shown in 2015 DCP project list	\$369,049
CF149N	CI	Community Facility	Kingsford Smith Ulm Reserve Upgrade- Ulm Reserve	Community Facility Upgrade	Glenroy	Area 011 Area 012	Kingsford Smith Ulm Reserve Council Report (11 August 2021), 2022-26 Council Budget	\$380,000
CF046	CI	Community Facility	Lake Reserve. Gaffney Street	Public Toilet Upgrade (north toilets)	Coburg	Area 004 Area 006	Same as shown in 2015 DCP project list	\$220,584
CF005	CI	Community Facility	Lake Reserve. Gaffney Street	South Public Toilets Upgrade	Coburg	Area 004 Area 006	Same as shown in 2015 DCP project list	\$211,198
CF150N	CI	Community Facility	Hosken Reserve. Pallett Street	Public Lighting Upgrade	Coburg North	Area 006	Aquatic and Leisure Strategy, 2022-26 Council Budget	\$717,250
CF070	CI	Community Facility	Mailer Reserve. Moreland Road	Tennis Facility Upgrade	Coburg	Area 003 Area 004	Same as shown in 2015 DCP project list	\$299,960
CF042	CI	Community Facility	McBryde Street Reserve. Moomba Park. 276 McBryde Street	Social Rooms Upgrade	Fawkner	Area 006	Same as shown in 2015 DCP project list	\$256,185



DCP No	Category	Туре	2022DCP Project Location	Description	Suburb	Charging Area	Reference Document	2022 Cost
CF002	CI	Community Facility	McDonald Reserve. 66 Bell Street	Public Toilet Upgrade	Coburg	Area 004	Same as shown in 2015 DCP project list	\$107,946
CF001	CI	Community Facility	Methven Park. 7 Methven Street	Public Toilet Upgrade	Brunswick East/North Fitzroy	Area 001 Area 002	Same as shown in 2015 DCP project list	\$56,319
CF026	CI	Community Facility	Morris Reserve. 11 Brentwood Avenue	Pavilion Upgrade	Pascoe Vale	Area 005	Same as shown in 2015 DCP project list	\$536,912
CF031	CI	Community Facility	Morris Reserve. 11 Brentwood Avenue	Store (building) Upgrade	Pascoe Vale South	Area 005	Same as shown in 2015 DCP project list	\$37,546
CF028	CI	Community Facility	Morris Reserve. 11 Brentwood Avenue	Public Toilet Upgrade	Pascoe Vale South	Area 005	Same as shown in 2015 DCP project list	\$107,946
CF133N	CI	Community Facility	Narre Narre Stadium. 9 Hillcrest Road	Stadium Upgrade	Oak Park	Area 008	Sport and Active Recreation Strategy	\$1,271,150
CF122	DI	Community Facility	North-West Brunswick Pre-School. 34 Rose Street	Pre-School Facility Upgrade	Brunswick	Area 002 Area 003 Area 006	Same as shown in 2015 DCP project list	\$304,301
CF006	CI	Community Facility	Oak Park Reserve. 563a Pascoe Vale Road	Pavillion Replacement	Pascoe Vale	Area 007 Area 008 Area 0011 Area 012	Same as shown in 2015 DCP project list	\$1,308,175
CF015	CI	Community Facility	Oak Park Sports and Aquatic Centre. 563a Pascoe Vale Road	Aquatic Facility Redevelopment (stage 4 of 5)	Oak Park	Area 007 Area 008 Area 0011 Area 012	Same as shown in 2015 DCP project list	\$1,955,535



DCP No	Category	Туре	2022DCP Project Location	Description	Suburb	Charging Area	Reference Document	2022 Cost
CF020	CI	Community Facility	Oak Park Sports and Aquatic Centre. 563a Pascoe Vale Road	Aquatic Facility Redevelopment (stage 5 of 5)	Oak Park	Area 007 Area 008 Area 0011 Area 012	Same as shown in 2015 DCP project list	\$1,694,797
CF121	DI	Community Facility	Park Street Child Care Centre. 785b Park Street	Childcare Facility Upgrade	Brunswick	Area 002 Area 003	Same as shown in 2015 DCP project list	\$228,671
CF134N	CI	Community Facility	Oak Park Sports and Aquatic Centre. 563a Pascoe Vale Road	Plant Room Renewal	Oak Park	Area 008	Aquatic and Leisure Strategy, 2022-26 Council Budget	\$332,500
CF007	CI	Community Facility	Raeburn Reserve. 8 to 42 Landells Road	Public Toilet Upgrade	Pascoe Vale	Area 006 Area 007	Same as shown in 2015 DCP project list	\$215,891
CF135N	CI	Community Facility	Rayner Reserve. 46a Devon Road	Public Toilet Upgrade	Pascoe Vale	Area 007	Public Toilet Strategy, 2022-26 Council Budget	\$142,500
CF101	CI	Community Facility	Rayner Reserve. 46a Devon Road	Cricket - Soccer Facility Upgrade	Oak Park	Area 007 Area 008	Same as shown in 2015 DCP project list	\$296,498
CF061	CI	Community Facility	Reddish Reserve. 42 Domain Street	Soccer 2 facility Upgrade	Glenroy	Area 010 Area 011	Same as shown in 2015 DCP project list	\$302,795
CF032	CI	Community Facility	Richards Reserve. 30 to 34 Charles Street	Community Facility Upgrade	Coburg	Area 006 Area 007 Area 009 Area 010	Same as shown in 2015 DCP project list	\$56,319
CF151N	CI	Community Facility	Richards Reserve. Charles Street	Natural Turf Renewal	Coburg North	Area 006	Sport and Active Recreation Strategy, 2022-26 Council Budget	\$323,000



DCP No	Category	Туре	2022DCP Project Location	Description	Suburb	Charging Area	Reference Document	2022 Cost
CF016	CI	Community Facility	Robinson Reserve. 104a Reynard Street	Public Toilet Upgrade	Coburg	Area 004	Same as shown in 2015 DCP project list	\$107,946
CF136N	CI	Community Facility	Saxon St Community Hub. Saxon Street	Community Facility Upgrade	Brunswick	Area 001 Area 002 Area 004	Saxon Street Development Concept Plan, 2022-26 Council Budget	\$21,505,150
CF095	CI	Community Facility	Shore Reserve. Reynard Street	Football- Cricket Facility Upgrade	Pascoe Vale South	Area 005	Same as shown in 2015 DCP project list	\$351,116
CF137N	CI	Community Facility	Snell Grove	Public Toilet Upgrade	Oak Park	Area 008	Public Toilet Strategy, 2022-26 Council Budget	\$171,000
CF152N	CI	Community Facility	Allard Park. Donald Street	Sportsfield Lighting Upgrade	Brunswick East/North Fitzroy	Area 001	Sport and Active Recreation Strategy, 2022-26 Council Budget	\$380,000
CF153N	CI	Community Facility	JP Fawkner Reserve. Francis Street	Sportsfield Lighting Upgrade	Oak Park	Area 008	Sport and Active Recreation Strategy, 2022-26 Council Budget	\$380,000
CF003	CI	Community Facility	Sussex Street Neighbourhood House. 237 Sussex Street	Community Facility Upgrade (Stage 2 of 3)	Coburg	Area 006 Area 007	Same as shown in 2015 DCP project list	\$1,955,535
CF013	CI	Community Facility	Sussex Street Neighbourhood House. 237 Sussex Street	Community Facility Upgrade (stage 3 of 3)	Coburg	Area 006 Area 007 Area 009 Area 010	Same as shown in 2015 DCP project list	\$1,955,535
CF019	CI	Community Facility	Temple Park. 24 Gray Street	Public Toilet Upgrade	Brunswick	Area 002	Same as shown in 2015 DCP project list	\$247,701



DCP No	Category	Туре	2022DCP Project Location	Description	Suburb	Charging Area	Reference Document	2022 Cost
CF051	CI	Community Facility	Temple Park. 24 Gray Street	Senior Citizens Centre Upgrade	Brunswick	Area 002	Same as shown in 2015 DCP project list	\$254,611
CF154N	CI	Community Facility	Coburg Tennis Club. 227A Bell Street	Tennis Facility Upgrade	Coburg	Area 004 Area 005	Sport and Active Recreation Strategy, 2022-26 Council Budget	\$304,000
CF047	CI	Community Facility	Lake Reserve. Gaffney Street	Public Toilets Upgrade (east of Harry Atkinson Art Centre)	Coburg	Area 004 Area 006	Same as shown in 2015 DCP project list	\$78,026
CF118	DI	Community Facility	Brunswick West Maternal & Child Heath Centre. 482 Victoria Street	Childcare Facility Upgrade	Brunswick West	Area 002 Area 003	Same as shown in 2015 DCP project list	\$222,931
CF079	CI	Community Facility	Wallace Reserve (North). 115 Justin Avenue	Community Facility Upgrade	Glenroy	Area 011 Area 012	Same as shown in 2015 DCP project list	\$344,956
CF096	CI	Community Facility	Wallace Reserve (South). 115 Justin Avenue	Community Facility Upgrade	Glenroy	Area 011 Area 012	Same as shown in 2015 DCP project list	\$344,614
DR12	DI	Drainage	Knole Street. South to Bond	Drainage Renewal	Hadfield	Area 010	Same as shown in 2015 DCP project list	\$13,037
RD0180	DI	Roads	O'Hea Street. Northgate to Burgundy (Part A)	Road Reconstruction	Pascoe Vale South	Area 007	Same as shown in 2015 DCP project list	\$138,191
RD0287	DI	Roads	Dale Avenue. Bradley to O'Hea (Part A)	Road Reconstruction	Pascoe Vale	Area 005	Same as shown in 2015 DCP project list	\$50,844



DCP No	Category	Туре	2022DCP Project Location	Description	Suburb	Charging Area	Reference Document	2022 Cost
RD0190	DI	Roads	Jessie Street. Station to West End to Dead End	Road Resurfacing	Coburg	Area 004	Same as shown in 2015 DCP project list	\$40,845
RD0178	DI	Roads	O'Hea Street. Anderson to Davern (Part B)	Road Reconstruction	Pascoe Vale South	Area 005	Annual Road Reconstruction & Resurfacing Program Information Sheet, 2022-26 Council Budget	\$295,541
CF097	CI	Community Facility	Wylie Reserve. 256-264 Union Street	Dog Club and Scout Hall Upgrades	Brunswick West	Area 003	Same as shown in 2015 DCP project list	\$76,725
RD0169	DI	Roads	De Carle Street The Grove-Rennie	Road Reconstruction	Coburg	Area 004	Annual Road Reconstruction & Resurfacing Program Information Sheet, 2022-26 Council Budget	\$260,738
RD0089	DI	Roads	Trevannion Street. Daley to View	Road Resurfacing	Glenroy	Area 011	Same as shown in 2015 DCP project list	\$14,179
RD1303N	DI	Roads	Chambers Street. Walsh to Edward Bend	Road Reconstruction	Coburg	Area 004	Annual Road Reconstruction & Resurfacing Program Information Sheet, 2022-26 Council Budget	\$16,500



DCP No	Category	Туре	2022DCP Project Location	Description	Suburb	Charging Area	Reference Document	2022 Cost
RD1302N	DI	Roads	Urquhart Street. Armstead to Carpark	Road Reconstruction	Coburg	Area 004	Annual Road Reconstruction & Resurfacing Program Information Sheet, 2022-26 Council Budget	\$19,100
RD1301N	DI	Roads	Spring Street. Connolly to Connolly	Road Reconstruction	Coburg	Area 004	Annual Road Reconstruction & Resurfacing Program Information Sheet, 2022-26 Council Budget	\$40,100
RD1300N	DI	Roads	Grey Court. Meadow to Dead End	Road Reconstruction	Coburg	Area 004	Annual Road Reconstruction & Resurfacing Program Information Sheet, 2022-26 Council Budget	\$7,600
RD1299N	DI	Roads	Barrys Lane. O'Hea to Dead End	Road Reconstruction	Coburg	Area 004	Annual Road Reconstruction & Resurfacing Program Information Sheet, 2022-26 Council Budget	\$9,700
RD1298N	DI	Roads	Hawthorn Street. Moreland to Benny	Road Reconstruction	Coburg	Area 004	Annual Road Reconstruction & Resurfacing Program Information Sheet, 2022-26 Council Budget	\$63,000



DCP No	Category	Туре	2022DCP Project Location	Description	Suburb	Charging Area	Reference Document	2022 Cost
RD1296N	DI	Roads	Preston Street. Munro to Reynard	Road Reconstruction	Coburg	Area 004	Annual Road Reconstruction & Resurfacing Program Information Sheet, 2022-26 Council Budget	\$73,000
RD1292N	DI	Roads	Upfield Shared Pathway at Batman Avenue	Pathway Upgrade	Coburg	Area 004	Annual Road Reconstruction & Resurfacing Program Information Sheet, 2022-26 Council Budget	\$171,000
RD1291N	DI	Roads	Kendall to Harding bridge over Merri Creek	Footbridge Upgrade	Coburg	Area 004	Annual Road Reconstruction & Resurfacing Program Information Sheet, 2022-26 Council Budget	\$404,700
RD1290N	DI	Roads	Mcpherson Street. Dead End to Reynard	Road Reconstruction	Coburg	Area 004	Annual Road Reconstruction & Resurfacing Program Information Sheet, 2022-26 Council Budget	\$237,500
RD1289N	DI	Roads	Marion Avenue. Whitby to Hope	Road Reconstruction	Brunswick West	Area 003	Annual Road Reconstruction & Resurfacing Program Information Sheet, 2022-26 Council Budget	\$570,000



DCP No	Category	Туре	2022DCP Project Location	Description	Suburb	Charging Area	Reference Document	2022 Cost
RD1288N	DI	Roads	Dalgety Street. Hope to Whitby	Road Reconstruction	Brunswick West	Area 003	Annual Road Reconstruction & Resurfacing Program Information Sheet, 2022-26 Council Budget	\$627,000
RD1287N	DI	Roads	Brunswick Activity Centre. Wilson Avenue	Streetscape Upgrade	Brunswick	Area 002	Wilson Avenue Stage 2 Streetscape Improvement Drawings, 2022-26 Council Budget	\$1,662,500
RD1286N	DI	Roads	Peveril Street. Sydney to Cameron	Road Reconstruction	Brunswick	Area 002	Annual Road Reconstruction & Resurfacing Program Information Sheet, 2022-26 Council Budget	\$319,200
RD1285N	DI	Roads	Patterson Street. Tinning to Albion	Road Reconstruction	Brunswick	Area 002	Annual Road Reconstruction & Resurfacing Program Information Sheet, 2022-26 Council Budget	\$305,900
RD1284N	DI	Roads	Newman Street. Pearson to Westboume	Road Reconstruction	Brunswick	Area 002	Annual Road Reconstruction & Resurfacing Program Information Sheet, 2022-26 Council Budget	\$331,370



DCP No	Category	Туре	2022DCP Project Location	Description	Suburb	Charging Area	Reference Document	2022 Cost
RD1283N	DI	Roads	Katawa Grove. Cooraminta to Dead End	Road Reconstruction	Brunswick	Area 002	Annual Road Reconstruction & Resurfacing Program Information Sheet, 2022-26 Council Budget	\$299,250
RD1282N	DI	Roads	Carnarvon Street. Dorothy to Stewart	Road Reconstruction	Brunswick	Area 002	Annual Road Reconstruction & Resurfacing Program Information Sheet, 2022-26 Council Budget	\$192,850
RD1281N	DI	Roads	Carnarvon Street. Blyth to Dorothy	Road Reconstruction	Brunswick	Area 002	Annual Road Reconstruction & Resurfacing Program Information Sheet, 2022-26 Council Budget	\$292,600
RD1280N	DI	Roads	Brunswick Activity Centre. Stewart Street	Streetscape Upgrade	Brunswick East/North Fitzroy	Area 001	Stewart Street Concept Plan, 2022-26 Council Budget	\$1,425,000
RD1258N	DI	Roads	Chris Court. Devereaux to Dead End	Road Reconstruction	Oak Park	Area 008	Annual Road Reconstruction & Resurfacing Program Information Sheet, 2022-26 Council Budget	\$218,500



DCP No	Category	Туре	2022DCP Project Location	Description	Suburb	Charging Area	Reference Document	2022 Cost
RD1257N	DI	Roads	Waratah Street. Derby to Erica	Road Reconstruction	Pascoe Vale	Area 007	Annual Road Reconstruction & Resurfacing Program Information Sheet, 2022-26 Council Budget	\$346,810
RD1256N	DI	Roads	Waratah Street. Erica to Derby	Road Reconstruction	Pascoe Vale	Area 007	Annual Road Reconstruction & Resurfacing Program Information Sheet, 2022-26 Council Budget	\$355,217
RD1255N	DI	Roads	Stennis Street. Lyking to Gaffney	Road Reconstruction	Pascoe Vale	Area 007	Annual Road Reconstruction & Resurfacing Program Information Sheet, 2022-26 Council Budget	\$425,600
RD1254N	DI	Roads	Shedden Street. Derby to Sussex	Road Reconstruction	Pascoe Vale	Area 007	Annual Road Reconstruction & Resurfacing Program Information Sheet, 2022-26 Council Budget	\$465,500
RD1252N	DI	Roads	Northumberland Road. Crowley to Rhodes	Road Reconstruction	Pascoe Vale	Area 007	Annual Road Reconstruction & Resurfacing Program Information Sheet, 2022-26 Council Budget	\$259,350



DCP No	Category	Туре	2022DCP Project Location	Description	Suburb	Charging Area	Reference Document	2022 Cost
RD1251N	DI	Roads	Northumberland Road. Arndt to Crowley	Road Reconstruction	Pascoe Vale	Area 007	Annual Road Reconstruction & Resurfacing Program Information Sheet, 2022-26 Council Budget	\$778,175
CF111	DI	Community Facility	Barry Beckett ChildCare Centre. 12 Connolly Avenue	Childcare Facility Upgrade	Coburg	Area 004 Area 006	Same as shown in 2015 DCP project list	\$777,912
CF112	DI	Community Facility	Anne Sgro ChildCare Centre. 45 May Street	Childcare Facility Upgrade	Coburg	Area 004 Area 006	Same as shown in 2015 DCP project list	\$1,580,072
CF113	DI	Community Facility	Hadfield MCHC. Volga Street	Childcare Facility Upgrade	Hadfield	Area 007 Area 010 Area 011	Same as shown in 2015 DCP project list	\$1,032,523
CF074	CI	Community Facility	Bridges Reserve City Oval. Bridges Reserve. Bell Street	Public Toilet Upgrade (south toilets, male and female)	Coburg	Area 004	Same as shown in 2015 DCP project list	\$135,519
CF049	CI	Community Facility	Middle Street Reserve. 90 Middle Street	Hadfield Community Hall Upgrade	Glenroy	Area 008 Area 009 Area 010 Area 011	Same as shown in 2015 DCP project list	\$459,942
CF043	CI	Community Facility	Parker Reserve. 2 Keady Street	Public Toilet Upgrade	Coburg North	Area 006	Same as shown in 2015 DCP project list	\$38,328
CF034	CI	Community Facility	Austin Crescent Reserve, opposite Gavin Park. 2 Austin Crescent	Community Facility Upgrade	Pascoe Vale	Area 007	Same as shown in 2015 DCP project list	\$131,412
CF054	CI	Community Facility	737 Pascoe Vale Road (relocated to 50 Wheatsheaf Road)	Glenroy Library New Facility	Glenroy	Area 008 Area 010 Area 011	Same as shown in 2015 DCP project list	\$1,133,428



DCP No	Category	Туре	2022DCP Project Location	Description	Suburb	Charging Area	Reference Document	2022 Cost
CF080	CI	Community Facility	Parker Reserve (South). 2 Keady Street	Pavilion Upgrade	Coburg	Area 004	Same as shown in 2015 DCP project list	\$85,418
CF099	CI	Community Facility	Campbell Reserve. 11 to 49 Moreland Road	Soccer facility Upgrade	Coburg	Area 004	Same as shown in 2015 DCP project list	\$261,729
DR3004N	DI	Drainage	Baxter Street. Sydney to Railway	Drainage Renewal	Coburg	Area 004	Annual Road Reconstruction & Resurfacing Program Information Sheet, 2022-26 Council Budget	\$150,000
RD1250N	DI	Roads	Kent Road. Bawden to Derby	Road Reconstruction	Pascoe Vale	Area 007	Annual Road Reconstruction & Resurfacing Program Information Sheet, 2022-26 Council Budget	\$375,185
RD1248N	DI	Roads	Daley Street. Cumberland to Alpine	Road Reconstruction	Pascoe Vale	Area 007	Annual Road Reconstruction & Resurfacing Program Information Sheet, 2022-26 Council Budget	\$365,750
RD1247N	DI	Roads	Bendigo Street. Alpine to Cumberland	Road Reconstruction	Pascoe Vale	Area 007	Annual Road Reconstruction & Resurfacing Program Information Sheet, 2022-26 Council Budget	\$352,450



DCP No	Category	Туре	2022DCP Project Location	Description	Suburb	Charging Area	Reference Document	2022 Cost
RD1245N	DI	Roads	Braemar Street. Melville to Reynard	Road Reconstruction	Pascoe Vale South	Area 005	Annual Road Reconstruction & Resurfacing Program Information Sheet, 2022-26 Council Budget	\$311,000
RD1001NR	DI	Roads	Truscott Street. West to Farview	Road Reconstruction	Glenroy	Area 011	Annual Road Reconstruction & Resurfacing Program Information Sheet, 2022-26 Council Budget	\$448,841
RD1000NR	DI	Roads	South Street. Sussex to East	Road Reconstruction	Hadfield	Area 010	Annual Road Reconstruction & Resurfacing Program Information Sheet, 2022-26 Council Budget	\$482,144
RD0840NR	DI	Roads	South Street. Sussex to East Glenroy	Road Reconstruction	Pascoe Vale	Area 007	Annual Road Reconstruction & Resurfacing Program Information Sheet, 2022-26 Council Budget	\$268,580
RD0804NR	DI	Roads	Curtin Avenue. David to Sutherland	Road Reconstruction	Hadfield	Area 010	Annual Road Reconstruction & Resurfacing Program Information Sheet, 2022-26 Council Budget	\$519,907



DCP No	Category	Туре	2022DCP Project Location	Description	Suburb	Charging Area	Reference Document	2022 Cost
RD0773NR	DI	Roads	Peterson Avenue. Claremont to Mehegan	Road Reconstruction	Coburg North	Area 006	Annual Road Reconstruction & Resurfacing Program Information Sheet, 2022-26 Council Budget	\$250,895
RD0088	DI	Roads	Glen Street. View to Delhi	Road Resurfacing	Glenroy	Area 011	Same as shown in 2015 DCP project list	\$34,981
RD0752NR	DI	Roads	Hatton Grove. Sydney to Dead End	Road Resurfacing	Coburg	Area 004	Annual Road Reconstruction & Resurfacing Program Information Sheet, 2022-26 Council Budget	\$51,000
RD0690NR	DI	Roads	O'Hea Street. Davern to Northgate (Part B)	Road Reconstruction	Pascoe Vale South	Area 005	Annual Road Reconstruction & Resurfacing Program Information Sheet, 2022-26 Council Budget	\$363,644
RD0688NR	DI	Roads	Lorne Street. Kiddle to Wilson	Road Reconstruction	Fawkner	Area 009	Annual Road Reconstruction & Resurfacing Program Information Sheet, 2022-26 Council Budget	\$625,352



DCP No	Category	Туре	2022DCP Project Location	Description	Suburb	Charging Area	Reference Document	2022 Cost
RD0671NR	DI	Roads	Mehegan Avenue. Murray to Peterson	Road Reconstruction	Coburg North	Area 006	Annual Road Reconstruction & Resurfacing Program Information Sheet, 2022-26 Council Budget	\$293,465
RD0656NR	DI	Roads	Lonsdale Street. O'Hea to Murray	Road Reconstruction	Coburg	Area 004	Annual Road Reconstruction & Resurfacing Program Information Sheet, 2022-26 Council Budget	\$433,786
RD0651NR	DI	Roads	Lorne Street. Hume to Wembley	Road Reconstruction	Fawkner	Area 009	Annual Road Reconstruction & Resurfacing Program Information Sheet, 2022-26 Council Budget	\$772,350
RD0609NR	DI	Roads	Maude Avenue. Hilda to Hilton	Road Reconstruction	Glenroy	Area 011	Annual Road Reconstruction & Resurfacing Program Information Sheet, 2022-26 Council Budget	\$775,067
RD0580NR	DI	Roads	Trevannion Street. Corrigan to Hilton	Road Reconstruction	Glenroy	Area 011	Annual Road Reconstruction & Resurfacing Program Information Sheet, 2022-26 Council Budget	\$489,298



DCP No	Category	Туре	2022DCP Project Location	Description	Suburb	Charging Area	Reference Document	2022 Cost
RD0579NR	DI	Roads	Peterson Avenue. Jackson to Outlook	Road Reconstruction	Coburg North	Area 006	Annual Road Reconstruction & Resurfacing Program Information Sheet, 2022-26 Council Budget	\$380,445
RD0574NR	DI	Roads	Daley Street. Trevannion to Hartington	Road Reconstruction	Glenroy	Area 011	Annual Road Reconstruction & Resurfacing Program Information Sheet, 2022-26 Council Budget	\$671,650
RD0548NR	DI	Roads	Claremont Street. Whitton to Jackson	Road Reconstruction	Coburg North	Area 006	Annual Road Reconstruction & Resurfacing Program Information Sheet, 2022-26 Council Budget	\$300,228
RD0471NR	DI	Roads	Suvla Grove. Sydney to Dead End	Road Resurfacing	Coburg North	Area 006	Annual Road Reconstruction & Resurfacing Program Information Sheet, 2022-26 Council Budget	\$439,831
RD0441NR	DI	Roads	Jersey Street. O'Hea to Gaffney	Road Reconstruction	Coburg	Area 004	Annual Road Reconstruction & Resurfacing Program Information Sheet, 2022-26 Council Budget	\$826,216



DCP No	Category	Туре	2022DCP Project Location	Description	Suburb	Charging Area	Reference Document	2022 Cost
RD0438NR	DI	Roads	Hillview Avenue. Reynard to Purches	Road Reconstruction	Pascoe Vale South	Area 005	Annual Road Reconstruction & Resurfacing Program Information Sheet, 2022-26 Council Budget	\$341,413
RD0372NR	DI	Roads	Williams Road. Mantell to Gaffney	Road Reconstruction	Coburg North	Area 006	Annual Road Reconstruction & Resurfacing Program Information Sheet, 2022-26 Council Budget	\$292,201
RD0313NR	DI	Roads	Fallon Street. Union to Collier (Right Carriageway)	Road Reconstruction	Brunswick	Area 002	Annual Road Reconstruction & Resurfacing Program Information Sheet, 2022-26 Council Budget	\$137,655
RD0312NR	DI	Roads	Trevannion Street. Melbourne to Corrigan	Road Reconstruction	Glenroy	Area 011	Annual Road Reconstruction & Resurfacing Program Information Sheet, 2022-26 Council Budget	\$556,995
RD0299NR	DI	Roads	Fallon Street Union to Collier (Left Carriageway)	Road Reconstruction	Brunswick	Area 002	Annual Road Reconstruction & Resurfacing Program Information Sheet, 2022-26 Council Budget	\$266,000



DCP No	Category	Туре	2022DCP Project Location	Description	Suburb	Charging Area	Reference Document	2022 Cost
RD0297NR	DI	Roads	Fallon Street. Union to Collier	Road Reconstruction	Brunswick	Area 002	Annual Road Reconstruction & Resurfacing Program Information Sheet, 2022-26 Council Budget	\$138,227
RD0210NR	DI	Roads	Truscott Street. West to Farview	Road Reconstruction	Hadfield	Area 010	Annual Road Reconstruction & Resurfacing Program Information Sheet, 2022-26 Council Budget	\$112,210
RD0184NR	DI	Roads	Flinders Street. O'Hea to Murray	Road Reconstruction	Coburg	Area 004	Annual Road Reconstruction & Resurfacing Program Information Sheet, 2022-26 Council Budget	\$475,000
RD0177NR	DI	Roads	Shore Grove. Mcmahons to Carr	Road Reconstruction	Coburg North	Area 006	Annual Road Reconstruction & Resurfacing Program Information Sheet, 2022-26 Council Budget	\$489,194
RD0174NR	DI	Roads	De Carle Street. Donald to Davies	Road Reconstruction	Brunswick	Area 002	Annual Road Reconstruction & Resurfacing Program Information Sheet, 2022-26 Council Budget	\$497,638



DCP No	Category	Туре	2022DCP Project Location	Description	Suburb	Charging Area	Reference Document	2022 Cost
CF027NR	CI	Community Facility	Fleming Park. 47 to 51 Albert Street	Other Community Buildings Upgrade	Brunswick East/North Fitzroy	Area 001	Fleming Park MasterPlan, 2022-26 Council Budget	\$3,011,710
CF094NR	CI	Community Facility	John Pascoe Fawkner Reserve. 1 Francis Street	Community Facility Upgrade	Oak Park	Area 007 Area 008 Area 011	Sport and Active Recreation Strategy, 2022-26 Council Budget	\$1,573,115
CF103NR	CI	Community Facility	McBryde Street Reserve. Moomba Park. 276 McBryde Street	Pavilion Upgrade	Fawkner	Area 009	Sport and Active Recreation Strategy, 2022-26 Council Budget	\$189,525
CF092NR	CI	Community Facility	Parker Reserve. 2 Keady Street	Basketball Facility Upgrade	Coburg North	Area 006	Sport and Active Recreation Strategy, 2022-26 Council Budget	\$285,000
CF030NR	CI	Community Facility	Shore Reserve. Reynard Street	Public Toilet Upgrade	Pascoe Vale South	Area 005	Public Toilet Strategy, 2022-26 Council Budget	\$71,250
RD0031NR	DI	Roads	South Street. Dickinson to Everitt	Road Reconstruction	Hadfield	Area 010	Annual Road Reconstruction & Resurfacing Program Information Sheet, 2022-26 Council Budget	\$755,250
RD0022NR	DI	Roads	Moascar Street. Gallipoli to Reynolds	Road Reconstruction	Pascoe Vale South	Area 005	Annual Road Reconstruction & Resurfacing Program Information Sheet, 2022-26 Council Budget	\$518,833



DCP No	Category	Туре	2022DCP Project Location	Description	Suburb	Charging Area	Reference Document	2022 Cost
CF014	CI	Community Facility	Fleming Park. 47 to 51 Albert Street	Community Hall Upgrade	Brunswick	Area 001 Area 002	Fleming Park MasterPlan, 2022-26 Council Budget	\$2,416,699
RD0069	DI	Roads	Grevillia Road. Snell to Albert	Road Resurfacing	Oak Park	Area 008	Same as shown in 2015 DCP project list	\$48,870
RD0833	DI	Roads	Colorado Street. Watt to Quick (Part A)	Road Resurfacing	Pascoe Vale	Area 007	Same as shown in 2015 DCP project list	\$17,978
RD0424	DI	Roads	Budds Street, Bell to Change Of Seal	Road Reconstruction	Coburg	Area 004	Same as shown in 2015 DCP project list	\$260,738
RD0667	DI	Roads	Muchell Grove, Rennie to Crozier	Road Reconstruction	Coburg	Area 004	Same as shown in 2015 DCP project list	\$287,464
RD0041	DI	Roads	Leinster Grove Jarvie-Dead End	Road Resurfacing	Brunswick East/North Fitzroy	Area 001	Same as shown in 2015 DCP project list	\$13,037
RD0045	DI	Roads	Hope Street Wallace-Melville	Road Resurfacing	Brunswick West	Area 003	Same as shown in 2015 DCP project list	\$33,564
RD0063	DI	Roads	View Street Trevannion-Maple	Road Resurfacing	Glenroy	Area 011	Same as shown in 2015 DCP project list	\$23,931
RD0084	DI	Roads	Row-2 Gladstone Lane Gladstone-1 Lytton	Road Resurfacing	Glenroy	Area 011	Same as shown in 2015 DCP project list	\$16,948
RD0193	DI	Roads	Victoria Street Boase-Sydney Right Carriageway	Road Resurfacing	Brunswick	Area 002	Same as shown in 2015 DCP project list	\$25,438



DCP No	Category	Туре	2022DCP Project Location	Description	Suburb	Charging Area	Reference Document	2022 Cost
RD0205	DI	Roads	Albion Street Sydney-Lillian	Road Resurfacing	Brunswick	Area 002	Same as shown in 2015 DCP project list	\$66,175
RD0317	DI	Roads	Hope Street Sutherland-Fraser-Both Carriagewayss	Road Resurfacing	Brunswick	Area 002	Same as shown in 2015 DCP project list	\$53,377
RD0334	DI	Roads	Calk Street Livingstone-Tilley	Road Resurfacing	Coburg North	Area 006	Same as shown in 2015 DCP project list	\$20,710
RD0359	DI	Roads	Henley Street The Boulevar-Brentwood	Road Resurfacing	Pascoe Vale South	Area 005	Same as shown in 2015 DCP project list	\$17,999
RD0910	DI	Roads	Reynard Street. Winifred to Lemnos	Road Resurfacing	Pascoe Vale	Area 007	Same as shown in 2015 DCP project list	\$36,863
RD1188	DI	Roads	O'Hea Street. Sussex to Lansdown	Road Resurfacing	Pascoe Vale	Area 007	Same as shown in 2015 DCP project list	\$24,405
RD0446	DI	Roads	Third Avenue Fourth-Fifth	Road Resurfacing	Brunswick	Area 002	Same as shown in 2015 DCP project list	\$17,086
RD0457	DI	Roads	Albion Street Leithead-Latrobe	Road Resurfacing	Brunswick	Area 002	Same as shown in 2015 DCP project list	\$38,068
RD0473	DI	Roads	Magdalen Street Cleve-Bell	Road Resurfacing	Pascoe Vale South	Area 005	Same as shown in 2015 DCP project list	\$19,555
RD0584	DI	Roads	Hilton Street Churchill-Cromwell	Road Resurfacing	Glenroy	Area 011	Same as shown in 2015 DCP project list	\$51,657



DCP No	Category	Туре	2022DCP Project Location	Description	Suburb	Charging Area	Reference Document	2022 Cost
RD0585	DI	Roads	Woodlands Avenue Hillview-Winifred	Road Resurfacing	Pascoe Vale South	Area 005	Same as shown in 2015 DCP project list	\$39,111
RD0588	DI	Roads	Albion Street Lillian-Austin	Road Resurfacing	Brunswick	Area 002	Same as shown in 2015 DCP project list	\$59,485
RD0605	DI	Roads	Selbourne Street Shaftesbury- Clarendon	Road Resurfacing	Coburg	Area 004	Same as shown in 2015 DCP project list	\$26,074
RD0647	DI	Roads	Moonee Blvd Bikepath Ch 28-Ch 238	Road Resurfacing	Glenroy	Area 011	Same as shown in 2015 DCP project list	\$31,313
RD0712	DI	Roads	Adler Grove Boundary-Tonkin	Road Resurfacing	Coburg North	Area 006	Same as shown in 2015 DCP project list	\$29,201
RD0776	DI	Roads	Minona Street Jukes-Denys	Road Resurfacing	Fawkner	Area 009	Same as shown in 2015 DCP project list	\$21,300
RD0778	DI	Roads	Jukes Road Boston-Change Of Seal	Road Resurfacing	Fawkner	Area 009	Same as shown in 2015 DCP project list	\$80,241
RD0784	DI	Roads	Major Road Hume-Bonwick	Road Resurfacing	Fawkner	Area 009	Same as shown in 2015 DCP project list	\$79,331
RD0821	DI	Roads	Grandview Street Chapman-William	Road Resurfacing	Glenroy	Area 011	Same as shown in 2015 DCP project list	\$54,536
RD0896	DI	Roads	Hilton Street Hartington-Trevannion	Road Resurfacing	Glenroy	Area 011	Same as shown in 2015 DCP project list	\$33,065



DCP No	Category	Туре	2022DCP Project Location	Description	Suburb	Charging Area	Reference Document	2022 Cost
RD0909	DI	Roads	Freeman Drive West-Liza - Part B	Road Resurfacing	Hadfield	Area 010	Same as shown in 2015 DCP project list	\$3,434
RD0909	DI	Roads	Freeman Drive West-Liza	Road Resurfacing	Glenroy	Area 011	Same as shown in 2015 DCP project list	\$12,921
RD1219	DI	Roads	Curtin Av - Brunswick West; Hopetoun - Dead End:Both Carriageways	Road Resurfacing	Brunswick West	Area 003	Same as shown in 2015 DCP project list	\$17,253
RD0231	DI	Roads	Princes Terrace Waverley-Springhall	Road Reconstruction	Pascoe Vale South	Area 005	Same as shown in 2015 DCP project list	\$51,077
RD4000N	DI	Roads	Athens Place. Devereaux To Dead End	Road Resurfacing	OAK PARK	Area 008	Annual Road Reconstruction & Resurfacing Program Information Sheet, 2022-26 Council Budget	\$35,200
RD4001N	DI	Roads	Kerr Avenue . Devereaux To Vincent	Road Resurfacing	OAK PARK	Area 008	Annual Road Reconstruction & Resurfacing Program Information Sheet, 2022-26 Council Budget	\$33,896
RD4002N	DI	Roads	Primula Boulevard. From Lanark To Adelaide	Road Resurfacing	Gowanbrae	Area 012	Annual Road Reconstruction & Resurfacing Program Information Sheet, 2022-26 Council Budget	\$70,399



DCP No	Category	Туре	2022DCP Project Location	Description	Suburb	Charging Area	Reference Document	2022 Cost
RD4003N	DI	Roads	Winn Grove. From Major To Ledger	Road Reconstruction	Fawkner	Area 009	Annual Road Reconstruction & Resurfacing Program Information Sheet, 2022-26 Council Budget	\$886,509
RD4004N	DI	Roads	Guilfoyle Avenue. From Bakers To Ulm Centre Line	Road Resurfacing	Coburg North	Area 006	Annual Road Reconstruction & Resurfacing Program Information Sheet, 2022-26 Council Budget	\$37,171
RD4005N	DI	Roads	Treloar Street. From Keady To Spry	Road Resurfacing	Coburg North	Area 006	Annual Road Reconstruction & Resurfacing Program Information Sheet, 2022-26 Council Budget	\$34,003
RD4006N	DI	Roads	Merlyn Street. From Boundary To Orvieto	Road Resurfacing	Coburg North	Area 006	Annual Road Reconstruction & Resurfacing Program Information Sheet, 2022-26 Council Budget	\$50,201
RD4007N	DI	Roads	Keady Street. From Sydney To Dead End	Road Resurfacing	Coburg North	Area 006	Annual Road Reconstruction & Resurfacing Program Information Sheet, 2022-26 Council Budget	\$67,305



DCP No	Category	Туре	2022DCP Project Location	Description	Suburb	Charging Area	Reference Document	2022 Cost
RD4008N	DI	Roads	Lily Street. From Sussex To Guilfoyle	Road Resurfacing	Coburg North	Area 006	Annual Road Reconstruction & Resurfacing Program Information Sheet, 2022-26 Council Budget	\$49,508
RD4009N	DI	Roads	Audrey Avenue. From Bakers To Leslie	Road Resurfacing	Coburg North	Area 006	Annual Road Reconstruction & Resurfacing Program Information Sheet, 2022-26 Council Budget	\$38,966
RD4014N	DI	Roads	Winifred Street. From John To Sylvester	Road Resurfacing	OAK PARK	Area 008	Annual Road Reconstruction & Resurfacing Program Information Sheet, 2022-26 Council Budget	\$25,523
RD4015N	DI	Roads	Ash Grove. From Vincent To Summit	Road Resurfacing	OAK PARK	Area 008	Annual Road Reconstruction & Resurfacing Program Information Sheet, 2022-26 Council Budget	\$41,565
RD4016N	DI	Roads	Hillcrest Road. From Plumpton To Cardinal	Road Resurfacing	OAK PARK	Area 008	Annual Road Reconstruction & Resurfacing Program Information Sheet, 2022-26 Council Budget	\$75,468



DCP No	Category	Туре	2022DCP Project Location	Description	Suburb	Charging Area	Reference Document	2022 Cost
RD4017N	DI	Roads	Hare Street. From Mcbryde To Dead End	Road Resurfacing	Fawkner	Area 009	Annual Road Reconstruction & Resurfacing Program Information Sheet, 2022-26 Council Budget	\$57,657
RD4018N	DI	Roads	Alec Crescent. From Hogan To Anderson	Road Resurfacing	Fawkner	Area 009	Annual Road Reconstruction & Resurfacing Program Information Sheet, 2022-26 Council Budget	\$64,679
RD4019N	DI	Roads	Seggan Circle. From Gowanbrae To Opp 31 Seggan	Road Resurfacing	Gowanbrae	Area 012	Annual Road Reconstruction & Resurfacing Program Information Sheet, 2022-26 Council Budget	\$14,379
RD4020N	DI	Roads	Bluebell Crescent. From Lilac To Clover	Road Resurfacing	Gowanbrae	Area 012	Annual Road Reconstruction & Resurfacing Program Information Sheet, 2022-26 Council Budget	\$25,080
RD4021N	DI	Roads	Iris Court. From Bluebell To Dead End	Road Resurfacing	Gowanbrae	Area 012	Annual Road Reconstruction & Resurfacing Program Information Sheet, 2022-26 Council Budget	\$8,213



DCP No	Category	Туре	2022DCP Project Location	Description	Suburb	Charging Area	Reference Document	2022 Cost
RD4022N	DI	Roads	Seggan Circle. From Gowanbrae To 1 Seggan	Road Resurfacing	Gowanbrae	Area 012	Annual Road Reconstruction & Resurfacing Program Information Sheet, 2022-26 Council Budget	\$6,864
RD0431	DI	Roads	Daphne Street. Waratah to O'Hea (Part A)	Road Reconstruction	Pascoe Vale South	Area 007	Same as shown in 2015 DCP project list	\$205,983



## **Disclaimer**

- 1. This report is for the confidential use only of the party to whom it is addressed ("Client") for the specific purposes to which it refers and has been based on, and takes into account, the Client's specific instructions. It is not intended to be relied on by any third party who, subject to paragraph 3, must make their own enquiries in relation to the issues with which this report deals.
- 2. HillPDA makes no representations as to the appropriateness, accuracy or completeness of this report for the purpose of any party other than the Client ("Recipient"). HillPDA disclaims all liability to any Recipient for any loss, error or other consequence which may arise as a result of the Recipient acting, relying upon or using the whole or part of this report's contents.
- 3. This report must not be disclosed to any Recipient or reproduced in whole or in part, for any purpose not directly connected to the project for which HillPDA was engaged to prepare the report, without the prior written approval of HillPDA. In the event that a Recipient wishes to rely upon this report, the Recipient must inform HillPDA who may, in its sole discretion and on specified terms, provide its consent.
- 4. This report and its attached appendices are based on estimates, assumptions and information provided by the Client or sourced and referenced from external sources by HillPDA. While we endeavour to check these estimates, assumptions and information, no warranty is given in relation to their reliability, feasibility, accuracy or reasonableness. HillPDA presents these estimates and assumptions as a basis for the Client's interpretation and analysis. With respect to forecasts, HillPDA does not present them as results that will actually be achieved. HillPDA relies upon the interpretation of the Client to judge for itself the likelihood of whether these projections can be achieved or not.
- 5. Due care has been taken to prepare the attached financial models from available information at the time of writing, however, no responsibility can be or is accepted for errors or inaccuracies that may have occurred either with the programming or the resultant financial projections and their assumptions.
- 6. This report does not constitute a valuation of any property or interest in property. In preparing this report HillPDA has relied upon information concerning the subject property and/or proposed development provided by the Client and HillPDA has not independently verified this information except where noted in this report.
- 7. In relation to any valuation which is undertaken for a Managed Investment Scheme (as defined by the Managed Investments Act 1998) or for any lender that is subject to the provisions of the Managed Investments Act, the following clause applies:
  - This valuation is prepared on the assumption that the lender or addressee as referred to in this valuation report (and no other) may rely on the valuation for mortgage finance purposes and the lender has complied with its own lending guidelines as well as prudent finance industry lending practices, and has considered all prudent aspects of credit risk for any potential borrower, including the borrower's ability to service and repay any mortgage loan. Further, the valuation is prepared on the assumption that the lender is providing mortgage financing at a conservative and prudent loan to value ratio.
- 8. HillPDA makes no representations or warranties of any kind, about the accuracy, reliability, completeness, suitability or fitness in relation to maps generated by HillPDA or contained within this report.

Liability limited by a scheme approved under the Professional Standards Legislation

V6.4



## **SYDNEY**

Level 3, 234 George Street

Sydney NSW 2000

GPO Box 2748 Sydney NSW 2001

t: +61 2 9252 8777

f: +61 2 9252 6077

e: <a href="mailto:sydney@hillpda.com">sydney@hillpda.com</a>

## **MELBOURNE**

Suite 114, 838 Collins Street

Docklands VIC 3008

t: +61 3 9629 1842

f: +61 3 9629 6315

e: melbourne@hillpda.com

WWW.HILLPDA.COM